### **BYLAW NO. 9920**

### The Zoning Amendment Bylaw, 2023 (No. 18)

The Council of the City of Saskatoon enacts:

#### Short Title

1. This Bylaw may be cited as *The Zoning Amendment Bylaw, 2023 (No. 18)*.

#### Purpose

- 2. The purpose of this Bylaw is to amend the Zoning Bylaw to rezone the lands described in the Bylaw from:
  - (a) an RMTN District to and an R1A District;
  - (b) an AG District to an M3 District;
  - (c) an M3 District to an R2 District;
  - (d) an IH District to an IL1 District;
  - (e) an RM1District to an R2 District;
  - (f) an IL1 to an MX1(H) District;
  - (g) a DCD1 District to an R2 District;
  - (h) an IH District to an IL1 District;
  - (i) a site not zoned to FUD, R1A and R2 Districts; and
  - (j) an R1 District to an R2 District.

### Zoning Bylaw Amended

3. Zoning Bylaw No. 8770 is amended in the manner set forth in this Bylaw.

### **RMTN District to R1A District**

4. The Zoning Map, which forms part of Bylaw No. <u>8770</u>, is amended by rezoning the

lands described in this section and shown as on Appendix "A" to this Bylaw from an RMTN District to an R1A District:

(a) Surface Parcel No.: 166108934 Legal Description: Blk/Par MR8-Plan102079526 Extension 0

### AG District to M3 District

- 5. The Zoning Map, which forms part of Bylaw No. 8770, is amended by rezoning the lands described in this section and shown as Bylaw from an AG District to an M3 District:
  - Surface Parcel No.: 135938931
    Legal Description: SW 20-36-05-3 Extension 126
    As described on Certificate of Title 81S35283, description 126

### M3 District to R2 District

6. The Zoning Map, which forms part of Bylaw No. 8770, is amended by rezoning the

lands described in this section and shown as on Appendix "C" to this Bylaw from an M3 District to an R2 District:

(a) Surface Parcel No.: 120597521 Legal Description: Blk/Par A-Plan FN4129 Extension 4 As described on Certificate of Title 89S53736

### IH District to IL1 District

7. The Zoning Map, which forms part of Bylaw No. 8770, is amended by rezoning the

lands described in this section and shown as because on Appendix "D" to this Bylaw from an IH District to an IL1 District:

| (a) | Surface Parcel No.: | 120175848   |
|-----|---------------------|---|
|     | Legal Description:  | Blk/Par C-Plan 78S22486 Extension 0<br>As described on Certificate of Title 84S01875(1) |

- (b) Surface Parcel No.: 203217106 Legal Description: Blk/Par BB-Plan 102214011 Extension 0
- (c) Surface Parcel No.: 203816066 Legal Description: Blk/Par MB5-Plan 102342709 Extension 0
- (d) Surface Parcel No.: 203854653 Legal Description: Blk/Par WW-Plan 102353644 Extension 0

on

#### **RM1** District to R2 District

8. The Zoning Map, which forms part of Bylaw No. 8770, is amended by rezoning the

lands described in this section and shown as EEEEEE and Appendix "E" to this Bylaw from an RM1 District to an R2 District:

(a) Surface Parcel No.: 165197762 Legal Description: Blk/Par MR3-Plan 102052325 Extension 0

### IL1 District to MX1(H) District

9. The Zoning Map, which forms part of Bylaw No. 8770, is amended by rezoning the

lands described in this section and shown as on Appendix "F" to this Bylaw from an IL1 District to an MX(H) District:

(a) Surface Parcel No.: 119848595
 Legal Description: Blk/par 11A-Plan F5554 Extension 0
 As described on Certificate of Title 78S00201

### **DCD1 District to R2 District**

- 10. The Zoning Map, which forms part of Bylaw No. 8770, is amended by rezoning the lands described in this section and shown as an Appendix "G" to this Bylaw from a DCD1 District to an R2 District:
  - (a) Surface Parcel No.: 145398392
    Legal Description: Blk/Par P-Plan 63S01249 Extension 1
    As described on Certificate of Title 63S01230A
  - (b) Surface Parcel No.: 164696990 Legal Description: Blk/Par L-Plan 63S01249 Extension 6 As shown on Plan 1019777274

### IH District to IL1 District

11. The Zoning Map, which forms part of Bylaw No. 8770, is amended by rezoning the

lands described in this section and shown as on Appendix "H" to this Bylaw from an IH District to an IL1 District:

- (a) Surface Parcel No.: 203171420 Legal Description: Blk/Par AA-Plan 102203569 Extension 0
- (b) Surface Parcel No.: 203882700 Legal Description: Blk/Par BB-Plan 102203569 Extension 1

### Site not Zoned to FUD District

- 12. The Zoning Map, which forms part of Bylaw No. 8770, is amended by rezoning the lands described in this section and shown as an Appendix "I" to this Bylaw from a site not zoned to an FUD District:
  - (a) Surface Parcel No.: 166154340 Legal Description: Blk/Par A-Plan 102089820 Extension 0

### Site not Zoned to R1A District

- 13. The Zoning Map, which forms part of Bylaw No. 8770, is amended by rezoning the lands described in this section and shown as on Appendix "J" to this Bylaw from a site not zoned to an R1A District:
  - (a) Surface Parcel No.: 166066993 Legal Description: Blk/Par A-Plan 102076321 Extension 0

### Site not Zoned to R2 District

- 14. The Zoning Map, which forms part of Bylaw No. 8770, is amended by rezoning the lands described in this section and shown as on Appendix "K" to this Bylaw from a site not zoned to an R2 District:
  - (a) Surface Parcel No.: 164771725 Legal Description: Blk/Par MB1-Plan 102018147 Extension 0

### **R1 District to R2 District**

- 15. The Zoning Map, which forms part of Bylaw No. 8770, is amended by rezoning the lands described in this section and shown as an Appendix "L" to this Bylaw from an R1 District to an R2 District:
  - (a) Surface Parcel No.: 136135492 Legal Description: Blk/Par MRR-Plan 68S24920 Extension 0

### **Coming into Force**

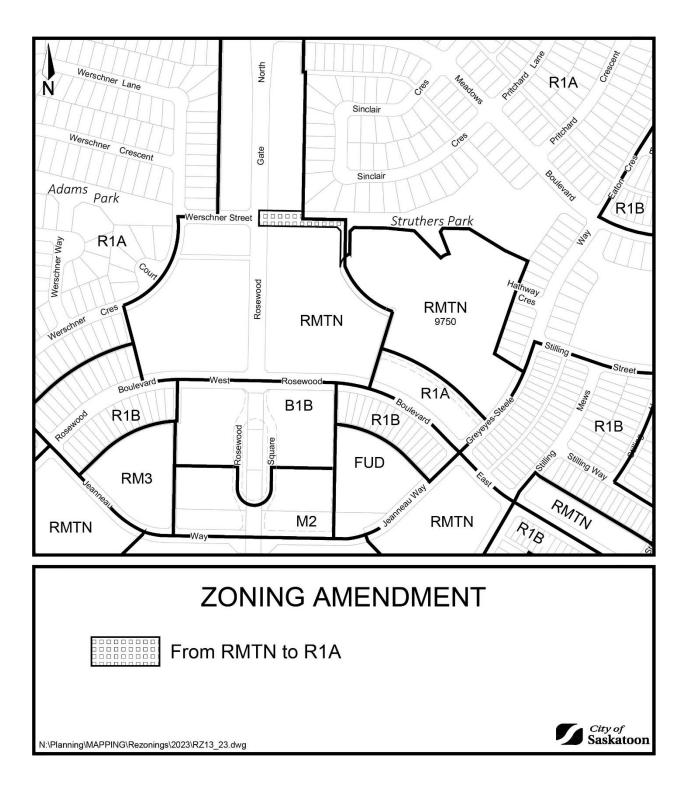
16. This Bylaw comes into force on the day of its final passing.

| Read a first time this            | day of | , 2023. |
|-----------------------------------|--------|---------|
| Read a second time this           | day of | , 2023. |
| Read a third time and passed this | day of | , 2023. |

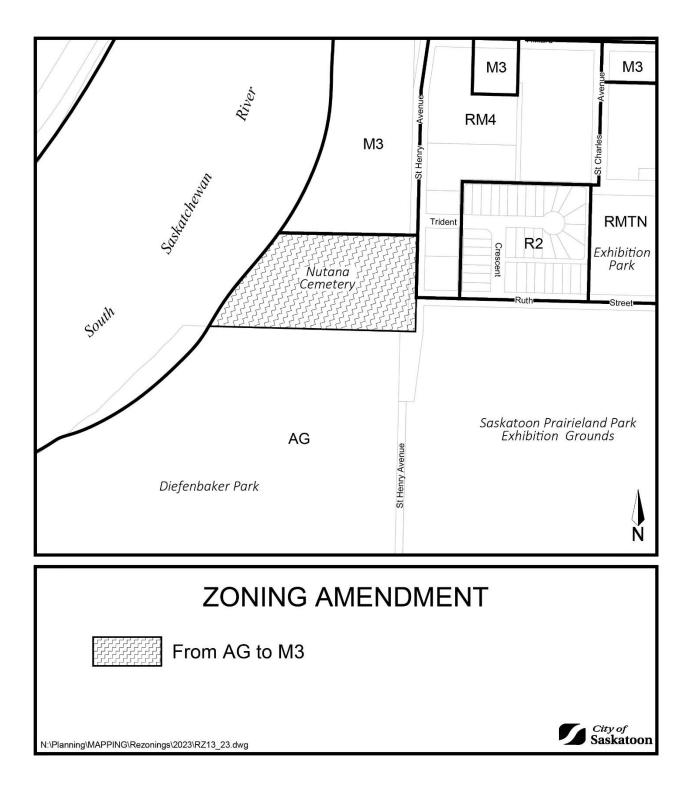
Mayor

City Clerk

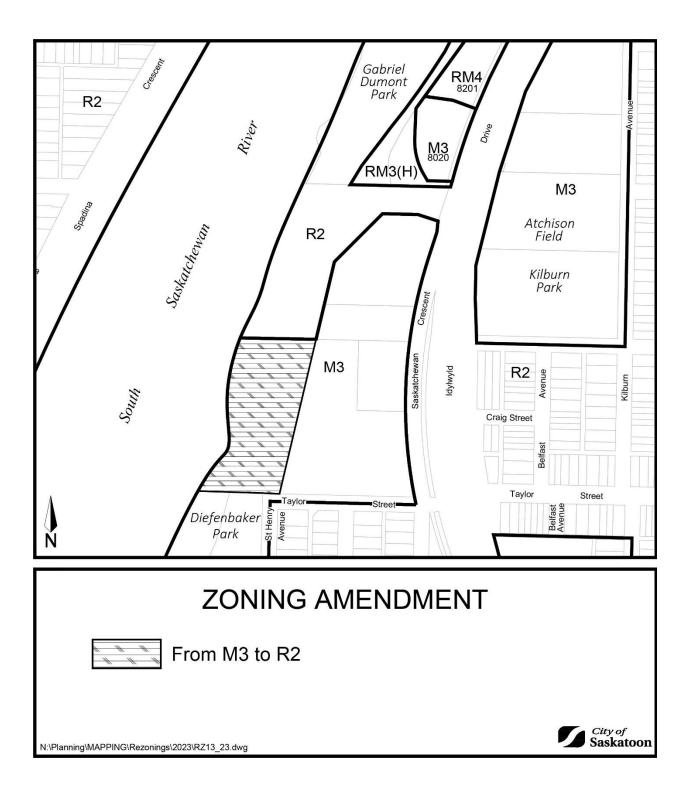
# Appendix "A"



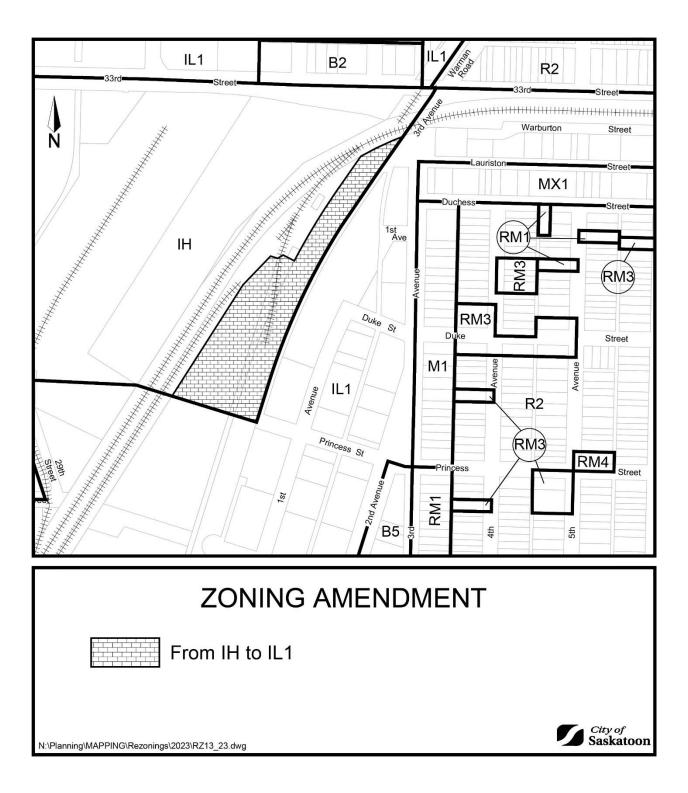
# Appendix "B"

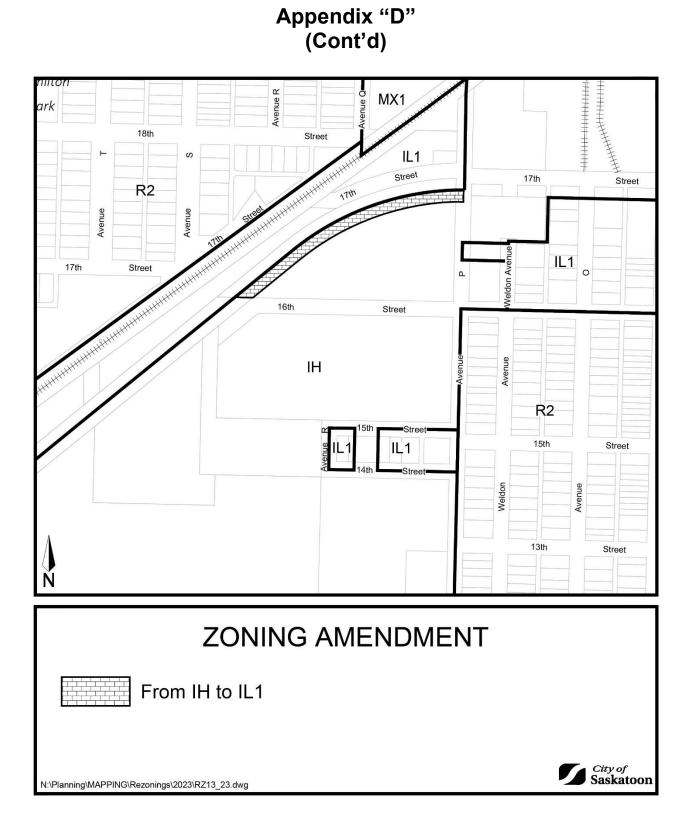


# Appendix "C"

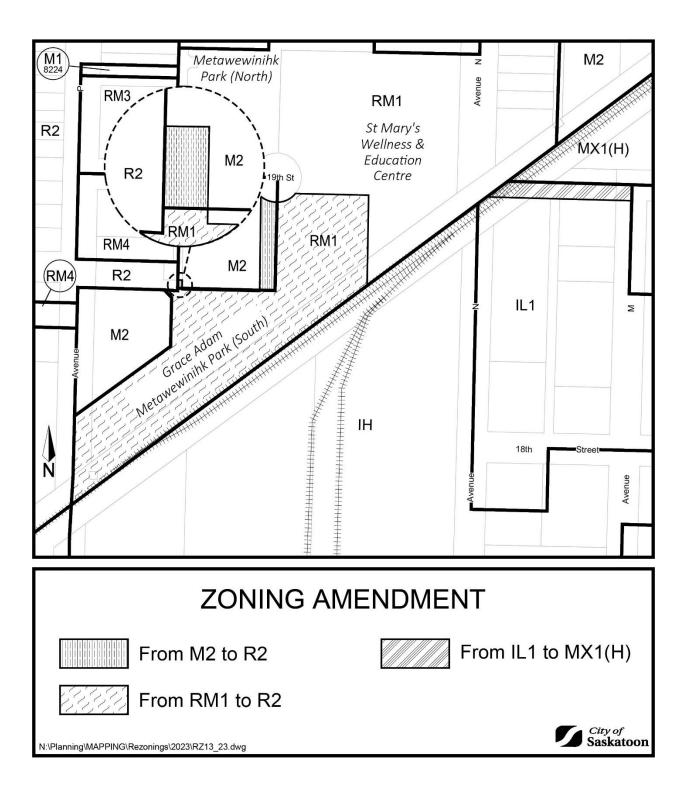


# Appendix "D"

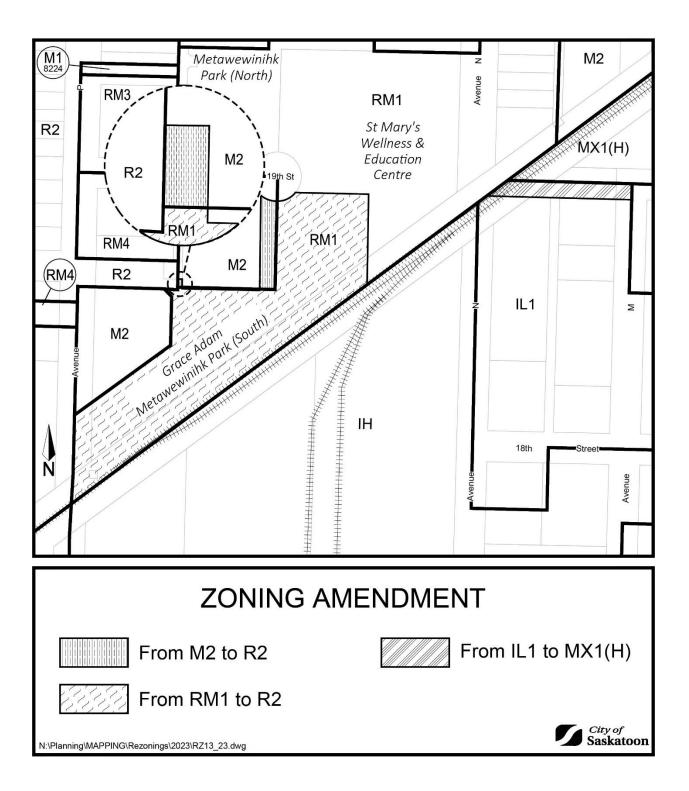




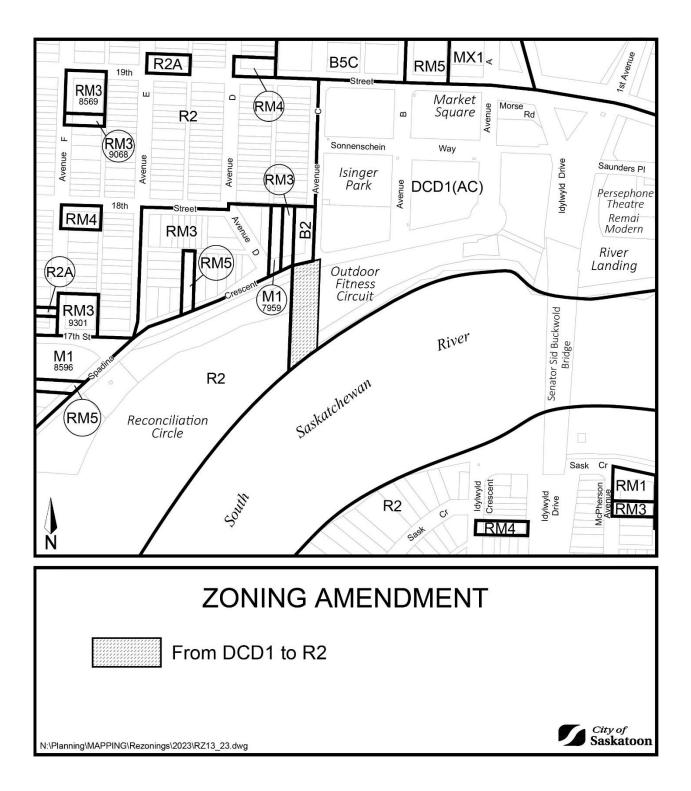
# Appendix "E"



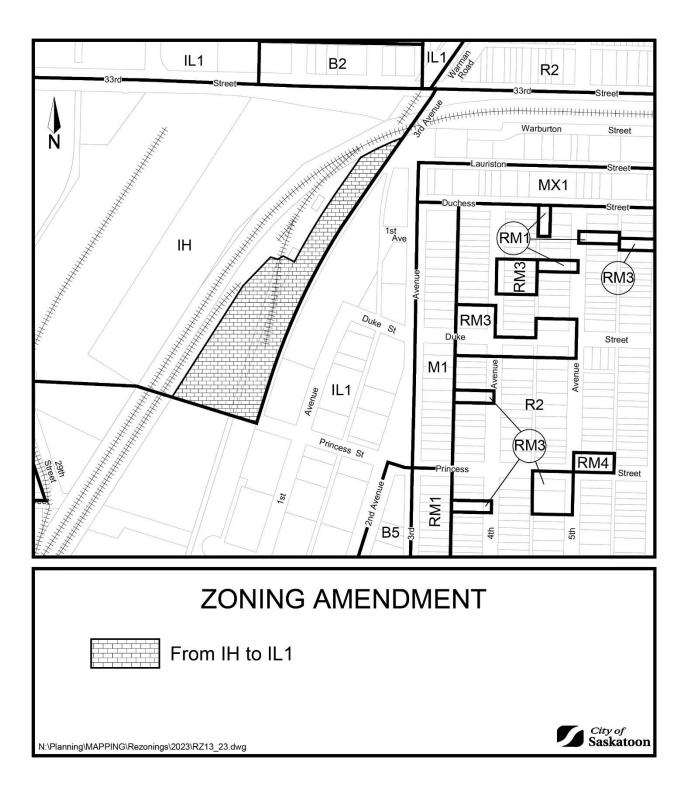
# Appendix "F"



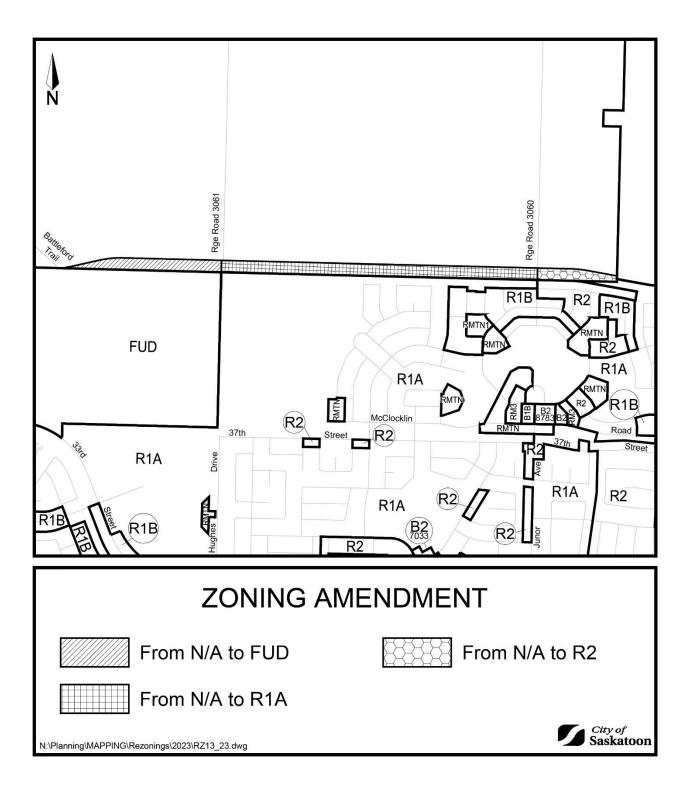
# Appendix "G"



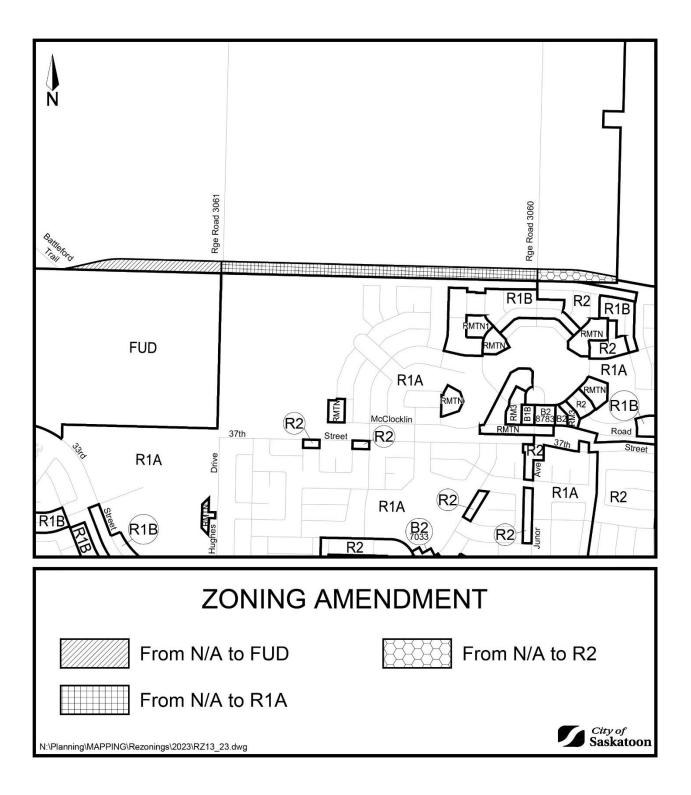
# Appendix "H"




# Appendix "I"



# Appendix "J"



# Appendix "K"



# Appendix "L"

