## **BYLAW NO. 9864**

# The Zoning Amendment Bylaw, 2023 (No.3)

The Council of the City of Saskatoon enacts:

#### **Short Title**

1. This Bylaw may be cited as *The Zoning Amendment Bylaw, 2023 (No.3)*.

#### **Purpose**

- 2. The purpose of this Bylaw is to amend the Zoning Bylaw to:
  - (a) improve parking standards applicable to designated spaces for people with a disability;
  - (b) update regulations related to rear yard dwelling groups in certain districts;
  - (c) revise uses in the MX1 District;
  - (d) update regulations in the Industrial Districts; and
  - (e) revise and restructure Appendix C.

## **Zoning Bylaw Amended**

3. The Zoning Bylaw No. 8770 is amended in the manner set forth in this Bylaw.

#### Section 2.0 Amended

- 4. Section 2.0 is amended by:
  - (a) adding the following after "above ground fuel storage tank":

""access aisle" means a designated area for drivers and passengers, including persons using mobility devices, to safely move from their parked vehicle to the access path and to their desired destination.

- "access path" means a planned route from a designated accessible parking space to an entrance of a destination and may include pedestrian accessibility ramps and other elements that facilitate accessibility.";
- (b) adding the following after "building, side line":
  - ""bulk data storage" means the use of a wholly enclosed building for the storage of information on operating data servers.";
- (c) adding the following after "community centre conversion":
  - ""contractor's yard" means a place used for the storage of construction materials, equipment, tools, products and vehicles.";
- (d) adding the following after "gross leasable floor area":
  - ""hazardous substance" means a hazardous substance as defined by The Hazardous Substance and Waste Dangerous Goods Regulations."; and
- (e) repealing the definition of "industrial complex" and substituting the following:
  - ""industrial complex" means a group of two or more detached principal buildings located on the same site, provided that each form of development comprising the industrial complex is a permitted or discretionary industrial use in the zoning district."

#### Section 4.0 Amended

- 5. (1) Subclause 4.7.2(1) is amended by striking out "Residential Uses and Live/Work Units in the MX1 District".
  - (2) The following paragraph is added after paragraph 4.7.2(2)(g):
    - "(h) For an existing approved discretionary use or those identified under section 3.6.1, if the intensity of use is increased from what was previously approved by Council, a new discretionary use application is required."
  - (3) Subclause 4.12.2(1) is amended as follows:
    - (a) striking out "." at the end of paragraph (a) and substituting "; and"; and
    - (b) adding the following paragraph after paragraph (a):

"(b) to any commercial, industrial, institutional or mixed-use development on a site abutting or having frontages or flankages along high frequency corridors as shown in Figure 6.7.".

#### Section 5.0 Amended

- 6. (1) Clause 5.7(3) is amended by:
  - (a) striking out "no";
  - (b) adding "not" before exceed in subclause (a);
  - (c) adding "not" before "have" in subclause (b);
  - (d) striking out "five" in subclause (b) and substituting "5";
  - (e) striking out "be more than" in subclause (c) and substituting "not exceed";
  - (f) adding "not" before "more than" in subclause (d);
  - (g) adding "or carport" after "garage" in paragraph (e) i);
  - (h) striking out "building" where it first appears in paragraph (e) ii) and substituting "above grade;
  - (i) striking out "gross" in paragraph (e) iii) and substituting "floor";
  - (j) repealing subparagraph (e) iii) a. and substituting the following:
    - "a. shall not exceed 54m<sup>2</sup> or the main floor area of the principal dwelling exclusive of an attached garage or carport, whichever is greater; and"
  - (k) striking out "less than" in both paragraphs (f) i) and ii) and substituting "at least";
  - (I) repealing subclause (g) and substituting the following:
    - "(g) for corner sites, be situated at least 0.75 metres from any property line abutting a flanking street and at least 1.2 metres from any portion of the principal building;" and

- (m) striking out "less than" in subclause (h) and substituting "at least".
- (2) Clause 5.55(1) is repealed.

#### **Section 6.0 Amended**

- 7. (1) Paragraph 6.2(2)(e)(ii) is amended by:
  - (a) repealing "designated or required parking for disabled persons" in the first column and substituting "accessible parking";
  - (b) striking out "3.9" in the second column and substituting "4.2"; and
  - (c) striking out "6.3 in the second column and substituting "6.9".
  - (2) Subclause 6.2(2)(j) is amended by:
    - (a) repealing paragraph (iii);
    - (b) adding "accessible" after "visitor parking and" in paragraph (vi); and
    - (c) striking out "for disabled persons" in paragraph (vi).
  - (3) Subclause 6.2(2)(I) is repealed.
  - (4) The following subsection is added after subsection 6.2:

#### **"6.2A Requirements for Accessible Parking**

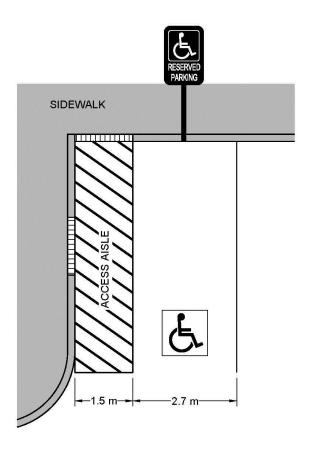
(1) For multiple-unit dwellings and dwelling groups, accessible parking spaces shall be provided, but not in addition to required parking spaces, in accordance with the following:

	Number of Accessible Parking Spaces
20 - 199 spaces	2
Each additional 100 spaces	2

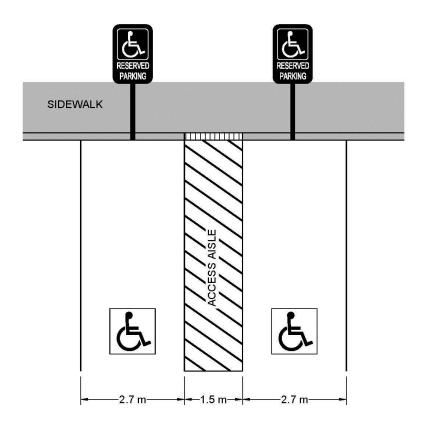
(2) For uses other than multiple-unit dwellings and dwelling groups, accessible parking spaces shall be provided, but not in addition to required parking spaces, in accordance with the following:

Number of Required Vehicle Parking Spaces	Number of Accessible Parking Spaces
4 - 50	1
51 - 400	1 space per 50
More than 400	8 spaces, plus 0.5% of total required parking

- (a) designated accessible parking spaces shall be located not farther than a 50 metre access path from a main entrance to the principal building or use on the subject site. The access path should include consideration of the location of catch basins and other obstructions and conform to the National Building Code requirements;
- (b) accessible parking spaces shall be designated as reserved by above grade signage containing the International Symbol of Access, and where surfaces are paved, the International Symbol of Access shall be marked on the pavement of the space along with diagonal markings to indicate the location of the access aisle; and
- (c) the access aisle shall be demarcated on the pavement of the space and the access path shall be provided from the access aisle to the building entrance.



Pedestrian Accessibility Ramp Permitted



Pedestrian Accessibility Ramp

(5) The chart contained in subclause 6.3.4(4) is amended by adding the following after "Theatres":

6

Warehouses	1 space per 93 m <sup>2</sup> of gross floor area for first 1000 m <sup>2</sup> , 1 space per 186 m <sup>2</sup>
Marchicacco	
	for gross floor area between 1000 m <sup>2</sup> and 10,000 m <sup>2</sup>

(6) Clause 6.3.6 is repealed and the following substituted:

## **"6.3.6 Parking and Loading Requirements for Mixed Use District 1**

- (1) Required parking and loading spaces may be located in front, side, and rear yards.
- (2) The minimum off-street parking standards for the MX1 District are set out in the following chart:

Uses	MX1 District
Arenas, rinks, and stadiums	1 space per 10m <sup>2</sup> of building floor area devoted to public assembly.
Boarding houses and apartments	1 space plus 1 space for each 4 units or beds, whichever is greater.
Car washes	3 spaces per bay for manual car washes, 1 space per bay, to a maximum of 6 spaces, for manual car washes with more than 1 bay and only 1 entrance door, and 6 spaces for automated car washes, with tandem parking permitted in all cases.
Commercial recreational uses and health clubs	1 space per 24m <sup>2</sup> of gross floor area, or for primarily outdoor recreational uses, 1 space per 4 patrons at design capacity.
Custodial care facilities	1 space plus 1 space per 5 persons enrolled in the facility.
Day cares and pre-schools	1 space plus 1 space per 10 persons enrolled in the facility.
Dwelling unit in conjunction with other non-residential use	1 space per dwelling unit.
Educational institutions	<ol> <li>1.2 spaces per classroom plus 1 space per 8 students at design capacity.</li> </ol>
Homestays	1 space plus at least 1 space for visitors.
Hostels	1 space plus 1 space per 2 units or beds, whichever is greater.
Hotels and motels	1 space per guest room, plus 1 space per 14m² of gross floor area devoted to public assembly, plus the applicable number of parking spaces for any other use contained on this site.
Microbreweries - type I	Within an area defined as an Established Neighbourhood, 1 space per 186m²of gross floor area. In all other areas, 1 space per 93m² of gross floor area.
Multiple-unit dwellings and dwelling groups	1 space per dwelling unit, plus 0.125 visitor spaces per dwelling unit. For sites abutting or having frontages or flankage along high-frequency transit corridors, 0.75 spaces per dwelling unit with a floor area of 56m² or less, plus 0.125 visitor spaces per dwelling unit; or 0.9 spaces per dwelling unit with a floor area greater than 56m², plus 0.125 visitor spaces per dwelling unit. Refer to subsection 6.7.
Nightclubs and taverns	1 space per 10m <sup>2</sup> of gross floor area devoted to public assembly.
Places of worship	1 space per 10 seats in main assembly area, or where no fixed seating is provided, 1 space per 7.5m² of gross floor area devoted to main assembly area. 1 space per 10m² of building floor area devoted to public assembly shall be provided for a

	hall or gymnasium that is accessory to the place of worship. The off-street parking requirement that is greater for the place of worship or the hall or gymnasium shall apply, but not both.
Private clubs	1 space per 30m <sup>2</sup> of gross floor area.
Private schools	1.2 spaces per classroom plus 1 space per 2 students at design capacity.
Public halls, catering halls, and assembly halls	1 space per 30m² of gross floor area.
Public garages	1 space per 50m <sup>2</sup> of gross floor area.
Residential care homes	0.75 spaces per staff member plus 1 space per 5 persons enrolled in the facility.
Restaurants and lounges	1 space per 30m <sup>2</sup> of gross leasable floor area.
Retail stores and shopping centres	1 space per 50m² of gross leasable floor area.
Service stations	1 space per 50m² of gross floor area.
Short-term rental properties	1 space per dwelling unit.
Special care homes	1 space per 3 beds plus 1 space per 4 employees.
Special needs housing	1 space per 4 dwelling units, plus 0.1 visitor parking spaces per dwelling unit.
Street townhouses	1 space per dwelling unit.
All other permitted and discretionary uses	1 space per 93m <sup>2</sup> of gross floor area.

#### **Section 7.0 Amended**

8. Clause 7.6(1) is amended by adding "North Industrial Area" after "C.N. Industrial Area".

#### **Section 8.0 Amended**

9. (1) The chart contained in clause 8.8.2 is amended by adding the following after "(13) Two-unit dwelling (TUD)":

(14) Secondary suites Refer to General Provisions Section 5.30

- (2) The Notes to Development Standards contained in clause 8.8.4 are amended by striking out "attached covered patio or deck or an attached raised patio or deck" and substituting "attached covered entry, patio and deck, or three season room" in note 5.
- (3) The chart contained in clause 8.9.2 is amended by adding the following after "(13) Two-unit dwelling (TUD)":

(14) Secondary suites	Refer to General Provisions Section 5.30	
		"

,

- (4) The Notes to Development Standards contained in clauses 8.9.4, 8.11.4 and 8.12.4 are amended by striking out "attached covered patio or deck or an attached raised patio or deck" and substituting "attached covered entry, patio and deck, or three season room" in note 5.
- (5) The Notes to Development Standards contained in clause 8.13.4 are amended by striking out "attached covered patio or deck or an attached raised patio or deck" and substituting "attached covered entry, patio and deck, or three season room" in note 4.
- (6) The Notes to Development Standards contained in clause 8.14.4 are amended by striking out "attached covered patio or deck or an attached raised patio or deck" and substituting "attached covered entry, patio and deck, or three season room" in note 6.

#### Section 9.0 Amended

- 10. (1) The Notes to Development Standards contained in clause 9.2.4 are amended by striking out "attached covered patio or deck or an attached raised patio or deck" and substituting "attached covered entry, patio and deck, or three season room" in note 5.
  - (2) The Notes to Development Standards contained in clause 9.3.4 are amended by striking out "attached covered patio or deck or an attached raised patio or deck" and substituting "attached covered entry, patio and deck, or three season room" in note 7(b).

#### **Section 11.0 Amended**

- 11. (1) Clause 11.2.1 is amended by adding the following after "public assembly":
  - "due to the proximity of the district to hazardous substance storage or manufacturing".
  - (2) The chart contained in Clause 11.2.3 is repealed and the following substituted:

"

	Minimum Development Standards (in Metres)							s)
IL2 District	Site Width						Building Height (Max.)	Site Coverage (Max.)
11.2.3 Prohibited Uses								
(1) Junk and salvage yards, vehicle wrecking yards, and other similar uses								

(2) Arsenals or gunpowder manufacturer or storage	
(3) Distillers and brewers	
(4) Intensive livestock operations and stockyards	
(5) Sawmills and planning mills	
(6) Chemical manufacturing	
(7) Steel mills, blast furnaces and smelters	
(8) Refining wholesaler storage of petroleum products or explosive derivatives thereof	
(9) Gas manufacturing, bulk storage or the filling of bulk cylinders	
(10) Bulk tank farms	
(11) Manufacturing, processing or packaging of food products	
(12) All uses of land, buildings and industrial processes that may be noxious or injurious, or constitute a nuisance beyond the boundaries of the subject site by reason of the production or emission of dust, smoke, refuse, matter, odour, gas, fumes, noise, vibration or other similar substances or conditions	

(3) Clause 11.3.1 is amended by adding the following after "public assembly":

"due to the proximity of the district to hazardous substance storage or manufacturing".

(4) The chart contained in Clause 11.3.3 is repealed and the following substituted:

"

	Minimum Development Standards (in Metres)							s)
IL3 District	Site Width	Site Depth					Building Height (Max.)	Site Coverage (Max.)
11.3.3 Prohibited Uses								
(1) Junk and salvage yards, vehicle wrecking yards, and other similar uses								
(2) Arsenals or gunpowder manufacturer or storage								
(3) Distillers and brewers								
(4) Intensive livestock operations and stockyards								
(5) Sawmills and planning mills								
(6) Chemical manufacturing								
(7) Steel mills, blast furnaces and smelters								
(8) Refining wholesaler storage of petroleum products or explosive derivatives thereof								
(9) Gas manufacturing, bulk storage or the filling of bulk cylinders								
(10) Bulk tank farms								
(11) Manufacturing, processing or packaging of food products								
(12) All uses of land, buildings and industrial processes that may be noxious or injurious, or								

	titute a nuisance beyond the boundaries of the ect site by reason of the production or emission st, smoke, refuse, matter, odour, gas, fumes, e, vibration or other similar substances or itions
--	--

(5) The chart contained in clause 11.4.2 is amended by repealing the following:

(14) Printing and publishing	30	900	6	3	6	12	40%	
								"

(6) The Notes to Development Standards contained in clause 11.4.5 are amended by repealing note 3 (b).

(7) Clause 11.6.1 is amended by adding the following after "public assembly":"due to the proximity of the district to hazardous substance storage or manufacturing".

(8) The chart contained in Clause 11.6.3 is repealed and the following substituted:

"

	Minimum Development Standards (in Metres)							
IH2 District	Site Width						Building Height (Max.)	Site Coverage (Max.)
11.6.3 Prohibited Uses								
(1) Junk and salvage yards, vehicle wrecking yards, and other similar uses								
(2) Arsenals or gunpowder manufacturer or storage								
(3) Intensive livestock operations and stockyards								

"

#### Section 12.0 Amended

12. Subsection 12.6 is repealed and the following substituted:

#### "12.6 MX1 - Mixed Use District 1

## **12.6.1 Purpose**

The purpose of the MX1 District is to facilitate reinvestment in core neighbourhoods, corridor infill sites and historic industrial areas of the city by encouraging mixed uses in new development, as well as promoting the rehabilitation of existing structures. The MX1 District is intended to facilitate a broad range of compatible commercial, light industrial, institutional, cultural, and residential uses.

#### 12.6.2 Permitted Uses

The Permitted Uses and Minimum Development Standards in an MX1 District are set out in the following chart:

	Minimum Development Standards (in Metres)								
MX1 District	Site Width	Site Depth	Site Area (m²)	Front Yard	Side Yard	Rear Yard	Building Height (Max.)		
12.6.2 Permitted Uses									
(1) Art galleries	7.5	30	225	0	0	0	14		
(2) Bakeries	7.5	30	225	0	0	0	14		
(3) Banquet halls	7.5	30	225	0	0	0	14		
(4) Boarding houses₄	7.5	30	225	0	0	4.5	10		
(5) Boarding apartments₄	15	30	450	01	0.75	4.5	24		
(6) Cannabis retail stores₅	7.5	30	225	0	0	0	14		
(7) Commercial parking lots	15	30	450	0	0	0	0		
(8) Commercial recreation uses	7.5	30	225	0	0	0	14		
(9) Community centres	7.5	30	225	0	0	0	14		
(10) Custodial care facilities – type I₄	7.5	30	225	0	0	4.5	10		
(11) Dry cleaners	7.5	30	225	0	0	0	14		
(12) Duplicating or copying centres	7.5	30	225	0	0	0	14		
(13) Dwelling groups₄	30	30	900	01	0	4.5	24		
(14) Dwelling units in conjunction with and attached to any other permitted use <sub>4</sub>	7.5	30	225	01	0	0	24		
(15) Educational institutions	7.5	30	225	0	0	0	14		
(16) Financial institutions	7.5	30	225	0	0	0	14		
(17) Funeral and wedding establishments	7.5	30	225	0	0	0	14		

(18) Funeral homes	7.5	30	225	0	0	0	14			
(19) Health clubs	7.5	30	225	0	0	0	14			
(20) Hostels – type I <sub>4</sub>	7.5	30	225	0	0	4.5	10			
(21) Hotels and motels	7.5	30	225	0	0	0	14			
(22) Indoor commercial recreation uses	7.5	30	225	0	0	0	14			
(23) Libraries	7.5	30	225	0	0	0	14			
(24) Live/work units₄	7.5	30	225	0	0.75	4.5	10			
(25) Manufacturing, processing, or packaging of food products	7.5	30	225	01	0	0	24			
(26) Medical clinics	7.5	30	225	0	0	0	14			
(27) Medical, dental and optical laboratories	7.5	30	225	0	0	0	14			
(28) Motion picture or recording studios	7.5	30	225	0	0	0	14			
(29) Multiple-unit dwellings4	15	30	450	01	0	4.5	24			
(30) Multiple live/work units₄	15	30	450	01	0	4.5	24			
(31) Offices and office buildings	7.5	30	225	01	0	0	24			
(32) One-unit dwellings (OUD) <sub>4</sub>	7.5	30	225	0	0.75	4.5	10			
(33) Two-unit dwellings (TUD)4	15	30	450	0	0.75	4.5	10			
(34) Semi-detached dwellings (SDD) <sub>4</sub>	7.5	30	225	0	0.75	4.5	10			
(35) Parking stations	15	30	450	0	Ref	Refer to Section 6.4				
(36) Personal service trades and health clubs	7.5	30	225	0	0	0	14			
(37) Photography studios	7.5	30	225	0	0	0	14			
(38) Places of worship	7.5	30	225	0	0	0	14			
(39) Private clubs	7.5	30	225	0	0	0	14			
(40) Private schools	7.5	30	225	0	0	0	14			
(41) Residential care homes – type I <sub>4</sub>	7.5	30	225	0	0	4.5	10			
(42) Restaurants and lounges	7.5	30	225	0	0	0	14			
(43) Retail stores	7.5	30	225	0	0	0	14			
(44) Shopping centres	15	30	450	0	0	0	14			
(45) Small animal grooming	7.5	30	225	0	0	0	14			
(46) Street townhouses <sub>4</sub>	7.5	30	225	0	0.75₃	4.5	10			
(47) Homestays	Refer to G	eneral Pro	visions Secti	on 5.51						
(48) Accessory buildings and uses	Refer to G	eneral Pro	visions Secti	on 5.7						
(49) Day cares, residential	Refer to G	eneral Pro	visions Secti	on 5.33						
unit dwelling	ge suites accessory to a one-Refer to General Provisions Section 5.43									
(51) Secondary suites	Refer to General Provisions Section 5.30									
52) Short-term rental properties Refer to General Provisions Section 5.52										

## 12.6.3 Prohibited Uses

		Minimum Development Standards (in Metres)								
	MX1 District	Site Width	Site Depth	Site Area (m²)	Front Yard	Side Yard <sub>2</sub>	Rear Yard	Building Height (Max.)		
12.6	3 Prohibited Uses							, ,		
(1)	Adult entertainment venues									
(2)	Adult mini-theatres									
(3)	Adult service agency									
(4)	All uses of land, buildings, and industrial									
	process that may be noxious or injurious, or									
	constitute a nuisance beyond the building									
	which contains it by reason of the									
	production or emission of dust, smoke,									
	refuse, matter, odour, gas, fumes, noise									
	vibration or other similar substances or									
	conditions									
(5)	Arsenals or explosives manufacturing or									
	storage									
(6)	Bus storage or repair yards									
(7)	Chemical manufacturing									
(8)	Contractor's yards									
(9)	Crematoriums									
(10)	Dangerous goods manufacturing									
(11)	Distilleries and breweries									
(12)	Gas manufacturing, bulk storage or the									
	filling of bulk gas cylinders									
(13)	Independent adult service agency									
(14)	Junk and auto salvage yards, automobile									
	wrecking yards, and other similar uses									
(15)	Pawnshops									
(16)	Refining or wholesale storage of petroleum									
	products or explosive derivatives thereof									
(17)	Sawmills and planing mills									
(18)	Steel mills, blast furnaces, smelters &									
	foundries									
(19)	Trucking terminals									

# 12.6.4 Discretionary Uses

The Discretionary Uses and Minimum Development Standards in an MX1 District are set out in the following chart:

		Minimum Development Standards (in Metres)							
	MX1 District	Site Width	Site Depth	Site Area (m²)	Front Yard	Side Yard <sub>2</sub>	Rear Yard	Building Height (Max.)	
12.6.	4 Discretionary Uses								
(1)	Car washes	7.5	30	225	0	0	0	10	
(2)	Custodial care facility – type II	15	30	450	0	0	4.5	10	
(3)	Day cares and preschools	7.5	30	225	0	0	4.5	10	
(4)	Gas bars and service stations	7.5	30	225	0	0	0	10	
(5)	Manufacturing, fabricating or processing, of materials, goods or products	7.5	30	225	01	0	0	24	
(6)	Hostels – type II	15	30	450	01	0	4.5	24	
(7)	Microbreweries – type I	7.5	30	225	01	0	0	24	
(8)	Motor vehicle dealers	7.5	30	225	0	0	0	10	
(9)	Nightclubs and taverns	7.5	30	225	01	0	0	24	
(10)	Public garages	7.5	30	225	0	0	0	10	
(11)	Residential care homes – type II	15	30	450	0	0	4.5	10	
(12)	Special care homes	15	30	450	01	0	4.5	24	
(13)	Special needs housing	15	30	450	01	0.75	4.5	24	

## 12.6.5 Notes to Development Standards

- 1 For any portion of the building above 14 metres, the front yard setback shall be 2 metres.
- 2 (a) Where an MX1 District abuts any R District site without an intervening lane, a minimum side yard shall be provided of 1.5 metres. This side yard shall be increased in width by 2 metres for any portion of the building above 14 metres.
  - (b) On a corner site along a flanking street or lane, a minimum side yard shall be provided of 1.5 metres. This side yard shall be increased in width by 2 metres for any portion of the building above 14 metres.
- 3 No side yard shall be required for an attached street townhouse dwelling with two shared common walls.
- All proposed developments containing residential uses shall be required to provide environmental reporting and if necessary, testing and remediation satisfactory to the Approving Authority, prior to receiving a development permit.

A cannabis retail store may not be permitted within 60 metres of an elementary or high school, park, community centre, public library, or day care centre subject to a discretionary use application process.

## 12.6.6 Landscaping

The regulations governing landscaping in an MX1 District are contained in **Section 7.0**.

#### 12.6.7 Signs

The regulations governing signs in an MX1 District shall be those contained in Signage Group No. 4 of **Appendix A – The Sign Regulations.** 

## **12.6.8 Parking**

The regulations governing parking and loading in an MX1 District are contained in **Section 6.3.6**.

## 12.6.9 Gross Floor Space Ratio

The gross floor space ratio shall not exceed 5:1.

#### 12.6.10 Outdoor Storage

Subject to the limitations provided in Section 5.38 2(b):

- (a) outdoor storage shall be permitted in side and rear yards subject to the provisions of clause (2), and
- (b) all areas set aside for outdoor storage must be suitably screened from view from any public streets.

## 12.6.11 On-Site Waste Spaces

The regulations governing on-site waste spaces in an MX1 District are contained in **Section 5.0**."

## **Appendix C Amended**

13. Appendix C attached to and forming part of Zoning Bylaw No. 8770 is repealed and substituted with the attached Schedule "A", to this Bylaw.

## **Coming Into Force**

14. This Bylaw comes into force on the day of its final passing.

Mayor		City Clerk	
Read a third time and passed this	day of		, 2023.
Read a second time this	day of		, 2023.
Read a first time this	day of		, 2023.

# Schedule "A"

# Appendix C to Zoning Bylaw No. 8770

Architectural Control District 1
South Downtown Local Area Design Plan

# TABLE OF CONTENTS

1.0 Introduction.	C-3
2.0 Proportion, Scale and Massing.	C-8
3.0 Walls	C-9
<u>4.0 Roofs</u>	C-10
5.0 Windows, Glazing, and Fenestration	C-10
6.0 Colour	C-11
7.0 Relationship to Parks	C-12
8.0 Relationship to Streetscape	C-12
9.0 Signage	C-13
10.0 Roadways	C-14
11.0 Parking, Loading, and Service Areas	C-14
12.0 Pedestrian Walkways and Hard Surface Amenities	C-16
13.0 Site and Building Exterior Lighting	C-16
14.0 Mechanical and Electrical Equipment	C-17
15.0 Landscape	C-18
16.0 Accessibility	C-19
17.0 Maps	C-19

#### 1.0 Introduction

The intent of these architectural controls is to allow for creative design, while ensuring quality design for development in the Direct Control District 1 (DCD1) that contribute to a built environment that celebrates the South Saskatchewan River in the city and aligns with the South Downtown Concept Plan.

## 1.1 Principles of the South Downtown Concept Plan:

- (1) Support and strengthen Downtown and Riversdale
- (2) Plan the A.L Cole and Gathercole sites together
- (3) Create a distinct identity and sense of place
- (4) Design to be a destination
- (5) Design for development viability
- (6) Appropriate density and building heights
- (7) Remember the past
- (8) Provide for special events
- (9) Ensure barrier-free access
- (10) Plan for all day and all seasons use
- (11) Ensure a mix of land uses
- (12) Plan for safety and security

## 1.2 Key elements for design in the South Downtown Concept Plan:

- (1) Landmarks
- (2) Strengthen connection and access
- (3) Mix of land uses
- (4) The riverfront as a stage
- (5) Ambient and special event lighting
- (6) Heritage and environmental interpretation
- (7) Streetscape and public art
- (8) Controlling development and design

## 1.3 Commercial Character Zone (Red)

(1) The Commercial Character Zone (CCZ) is the largest character zone within the South Downtown Local Area Design Plan (Plan). It is located between

- the Riverbank Park Character Zone (RPCZ) and the Downtown and Riversdale commercial areas. The CCZ blends into the Residential Character Zone (RCZ) on the west, the Senator Sid Buckwold Bridge, and incorporates the existing Meewasin office at its easternmost extent.
- (2) Since the incorporation of the City of Saskatoon (City), properties in this zone consisted of the Gathercole site, parking lots, and naturalized areas. In more recent years, this zone has seen significant development on the east side of the Senator Sid Buckwold Bridge, including: the Remai Modern, Remai Arts Centre Persephone Theatre, a hotel, a condominium building, a public plaza, and office buildings equipped with ground floor retail.
- (3) As the CCZ spans both sides of the Senator Sid Buckwold Bridge, appropriate visual and physical linkages between the east and west side of the bridge are required so that the South Downtown appears as a coherent whole.
- (4) The continuity of the Riversdale and Downtown Business Improvement Districts into the CCZ is considered an important requirement in ensuring a unified commercial development plan.
- (5) In areas within the DCD1 district where high-rises are permitted, sensitively design new high-rises to act as landmarks for the lower-rise developments closer to the river.
- (6) The following photos show the CCZ as of July 2022:



Looking northeast from the Sid Buckwold Bridge towards the CCZ



Looking northeast from the southern end of Avenue A South



Looking north from the pathway west of the Remai, towards Saunders Place



Looking east towards the Farmer's Market property



Transition Zone, mural on the pedestrian pathway under Sid Buckwold Bridge



Looking west towards Parcel Y

## 1.4 Residential Character Zone (Blue)

- (1) The RCZ generally is defined as an area bounded by the CCZ on the east, the existing low density residential area of Riversdale on the west, the RPCZ on the south, and the Business Improvement District of Riversdale on the north. Low-rise apartments, condominiums, and town homes will be the major type of development within this zone, with some opportunity for accessory ground floor commercial as a secondary use.
- (2) The built form in the RCZ acts as a transitional area. Where buildings rise in height from the low density residential area in Riversdale, to multi-unit residential throughout the RCZ, and gradually increasing to higher buildings in the CCZ.
- (3) Reflect the architectural style of the character homes of Riversdale in new multi-unit development in the RCZ to encourage a transition in architectural style between Riversdale and Downtown.

## (4) The following photos show Riversdale and the RCZ as of July 2022:



Conversion of Riversdale character home into art gallery



Riversdale streetscape



Avenue C South, looking north



Multi-unit conversion of Riversdale character home



Electrical substation on Avenue C South



Little Free Library in Riversdale

## 1.5 Riverbank Park Character Zone (Green)

(1) The RPCZ is defined as the area between the South Saskatchewan River and Spadina Crescent, or the area 60 metres inland and parallel to the 1991 shoreline. Development within this area will be limited to certain key locations, ensuring this area has a similar character to other publicly accessible sections of the riverbank in the City. As such, the RPCZ's

- character is mostly defined by the landscape the existing City of Saskatoon Park system and the South Saskatchewan River.
- (2) Understanding that the riverfront in Saskatoon is a stage for events year-round, is key to the development of any sites within the RPCZ. Boat tours, dragon and power boat races, concerts, cultural and environmental interpretation, firework displays, skating, curling, and a variety of festivals take advantage of the Meewasin Valley Park system. It is anticipated and desired that these types of public events will be enhanced by any development within the RPCZ.
- (3) Protect the natural and heritage resources and/or enhance the leisure and educational use of the Meewasin Valley through improvements to the RPCZ.
- (4) The following photos show the RPCZ as of July 2022:



Looking south over the South Saskatchewan River from pedestrian pathway



Looking east towards the River Landing Pavilion Building



Looking west under the Sid Buckwold Bridge on the pedestrian pathway



Looking west towards the A.L Cole Pump House, a Heritage Register Property



Looking south towards the River Landing Amphitheater



Adult fitness circuit in Victoria Park

## 2.0 Proportion, Scale and Massing

## 2.1 Intent and Regulations for all Character Zones

(1) New developments should be proportionate and integrate with neighbouring buildings. Within the height and floor area regulations described in the DCD1 district, development should incorporate sensitive design elements that break down perceived scale and mass to create comfortable, sunlit, human-scaled pedestrian environments and streetscapes.

#### 2.2 Commercial Character Zone

- (1) Consider the impact of development on access to sunlight for adjacent sites.
- (2) Consider the impact of development on the acceleration or alteration of wind patterns.
- (3) Incorporate variable elevations in development to reduce massing.
- (4) Use articulation on the facades of taller buildings to create architectural interest.

#### 2.3 Residential Character Zone

- (1) Ensure individual units in residential buildings have access to adequate light and privacy.
- (2) Complement the proportion, scale, and massing of the existing one-unit dwellings on the west side of Avenue C South.
- (3) There is no limit to the number of attached townhouse units.

#### 2.4 Riverbank Park Character Zone

(1) Use building massing to complement the parks, enhance the public realm, and celebrate the river.

#### 3.0 Walls

#### 3.1 Intent and Regulations for all Character Zones

- (1) Design walls to contribute to an interesting streetscape. Use materials similar to those found in both Riversdale and Downtown to create a relationship between new and existing developments.
- (2) A variety of exterior cladding materials, excluding fenestration are encouraged.
- (3) Bare concrete, other than split-faced concrete block, will not be permitted as a wall finish.
- (4) Incorporate the rainscreen principle into building wall design where necessary.
- (5) Blank walls are not permitted at grade level.

#### 3.2 Commercial Character Zone

- (1) Use durable, high-quality materials for cladding on all building faces.
- (2) Prefinished metal siding other than what is noted above is permitted only for mechanical and electrical penthouses at roof level above 27 metres.

#### 3.3 Residential Character Zone

- (1) Provide variety in building facades.
- (2) Use architectural features to relate multi-unit buildings to the low density residential context of Riversdale.
- (3) Use durable, high-quality materials for cladding on all building faces. This includes natural stone, cultured stone, brick, split-faced concrete block masonry, EIFS/acrylic stucco, aluminum composite panels, prefinished metal, aluminum shingles, clay tile facade system, porcelain enameled steel panels, ceramic tile, glazing, wood siding, cement-board siding, and limited use of vinyl siding.

#### 3.4 Riverbank Park Character Zone

(1) Durable and graffiti-resistant materials are preferred for walls built in the public realm.

#### 4.0 Roofs

## 4.1 Intent and Regulations for all Character Zones

- (1) Design roofs to be functional and to be viewed from the street, from above, and from a distance.
- (2) Design roofs to include snow and ice stops.
- (3) Incorporate green roofing systems into building design.
- (4) Consider incorporating architectural features such as patterning and colour in ballasts or membranes.
- (5) Screen rooftop equipment where feasible and reasonable to do so.
- (6) Design low-slope roofs to slope into internal drains.
- (7) Rooftop occupancies may be incorporated into building design.

#### 4.2 Commercial Character Zone

(1) Refer to section 4.1 for roof regulations for the CCZ.

#### 4.3 Residential Character Zone

(1) Refer to section 4.1 for roof regulations for the RCZ.

#### 4.4 Riverbank Park Character Zone

- (1) Roof forms that extend into the parks, such as pergolas, porches, verandas, or conservatories, are encouraged.
- (2) Design roofs to prevent access by non-authorized personnel.

#### 5.0 Windows, Glazing, and Fenestration

#### 5.1 Intent and Regulations for all Character Zones

- (1) Encourage high quality, functional, energy-efficient materials and patterns that relate to those of the adjacent developments and existing buildings to encourage a degree of consistency across the South Downtown.
- (2) Transparent and translucent windows are encouraged.

- (3) Use windows and other architectural features to encourage "eyes on the street" at grade level.
- (4) Use window systems that are appropriate for the climate.
- (5) The use of awning, casement, and fixed window types are encouraged.
- (6) Reflective coatings should not result in mirrored surfaces.

#### 5.2 Commercial Character Zone

- (1) Use fenestration patterns that are complementary to patterns within adjacent developments.
- (2) Orient upper-level fenestration towards the street and any adjacent public amenity spaces.
- (3) Include fenestration on upper walls where possible.

#### 5.3 Residential Character Zone

- (1) Use fenestration patterns that are complementary to patterns within adjacent developments.
- (2) Orient upper-level fenestration towards the street and any adjacent public amenity spaces.

#### 5.4 Riverbank Park Character Zone

(1) Orient fenestration towards the pedestrian pathways, amenity spaces and any adjacent streets.

#### 6.0 Colour

## 6.1 Intent and Regulations for all Character Zones

- (1) To create a built environment that invites in residents and visitors through colourful building and features design.
- (2) Use a variety of colours in building design that will be visible from the street.

#### 6.2 Commercial Character Zone Specific Regulations

(1) Refer to section 6.1 for colour regulations for the CCZ.

## 6.3 Residential Character Zone Specific Regulations

(1) Use colour to differentiate between dwelling units.

## 6.4 Riverbank Park Character Zone Specific Regulations

(1) Refer to section 6.1 for colour regulations for the RPCZ.

## 7.0 Relationship to Parks

## 7.1 Intent and Regulations for all Character Zones

- (1) Provide pedestrian access to the riverbank and park amenities from new developments.
- (2) Provide connections to the surrounding parks, streets, bridges, pathways, and riverbank where possible.
- (3) Public amenities such as decks, boardwalks, or patios are encouraged.
- (4) Incorporate river views into publicly accessible areas of a development where possible.
- (5) Provide outdoor seating for food services.

## 7.2 Commercial Character Zone Specific Regulations

(1) Refer to section 7.1 for relationship to parks regulations for the CCZ.

## 7.3 Residential Character Zone Specific Regulations

(1) Refer to section 7.1 for relationship to parks regulations for the RCZ.

## 7.4 Riverbank Park Character Zone Specific Regulations

(1) Refer to section 7.1 for relationship to parks regulations for the RPCZ.

#### 8.0 Relationship to Streetscape

#### 8.1 Intent and Regulations for all Character Zones

- (1) To create a built environment with connections between the public and private realm.
- (2) Locate main entrances adjacent to the sidewalk the building is facing at grade level. Design entrances to be easily identifiable and architecturally distinct.
- (3) Incorporate all-season street-side or rooftop outdoor patios where feasible.

#### 8.2 Commercial Character Zone Specific Regulations

- (1) Screen parking areas.
- (2) Design street facing walls to include windows.
- (3) Connect building entrances to public sidewalks with barrier-free pathways.
- (4) Include weather protection along public sidewalks such as awnings or canopies.

## 8.3 Residential Character Zone Specific Regulations

- (1) Incorporate design elements from development in the adjacent Riversdale neighbourhood.
- (2) Use existing public streets where possible. Enhance and extend the local street network into the new development to create strong visual and physical links with the adjacent neighbourhood.
- (3) Provide safe and easily accessible pedestrian links to destinations within the neighbourhood.
- (4) Avoid gated communities and dead-end roads.
- (5) Landscape and fence residential front setbacks to create visual consistency with Riversdale.
- (6) Incorporate usable private open spaces, including porches, balconies, patios, or roof terraces.
- (7) Orient windows towards the street(s).
- (8) Locate the main facade parallel to the street and set in line with adjacent buildings.
- (9) Construct buildings to face and define the edges of any adjacent public park or accessible open spaces.
- (10) Design main entrances to face a public street.
- (11) Incorporate ground-oriented units into residential buildings along public streets. Design each unit with an individual front door accessible from the street.

#### 9.0 Signage

## 9.1 Intent and Regulations for all Character Zones

- (1) To guide the design of signage to contribute to the sense of identity for South Downtown and the pedestrian environment.
- (2) Locate signage on awnings and canopies, or hang signage perpendicular to building faces.
- (3) Design signage to be pedestrian-oriented and scaled.
- (4) Limit the use of lit signage.

## 9.2 Commercial Character Zone Specific Regulations

(1) Refer to section 9.1 for signage regulations for the CCZ.

### 9.3 Residential Character Zone Specific Regulations

(1) Refer to section 9.1 for signage regulations for the RCZ.

## 9.4 Riverbank Park Character Zone Specific Regulations

(1) Refer to section 9.1 for signage regulations for the RPCZ.

## 10.0 Roadways

## 10.1 Intent and Regulations for all Character Zones

- (1) To guide the design of vehicular roadways to create a cohesive South Downtown.
- (2) Incorporate pavers to road design where possible to complement the design of the 2<sup>nd</sup> Avenue South and Avenue A South extensions.
- (3) Design roadways intended for internal circulation similarly to the design of public roads.
- (4) Design internal roads to provide access for all-weather conditions.
- (5) Design internal roads to have adequate drainage.
- (6) Where pavers are used, consider how to prevent upheaval caused by temperature fluctuations.

## 10.2 Commercial Character Zone Specific Regulations

(1) Refer to section 10.1 for roadway regulations for the CCZ.

# 10.3 Residential Character Zone Specific Regulations

(1) Refer to section 10.1 for roadway regulations for the RCZ.

## 10.4 Riverbank Park Character Zone Specific Regulations

(1) Refer to section 10.1 for roadway regulations for the RPCZ.

## 11.0 Parking, Loading, and Service Areas

#### 11.1 Intent and Regulations for all Character Zones

(1) To facilitate parking, loading, and service areas that enhance the experience of residents and visitors.

- (2) Where surface parking is provided, provide an all-weather, adequately drained hard surface.
- (3) Incorporate pavers into parking area design where possible to complement the design of the 2<sup>nd</sup> Avenue South and Avenue A South extensions.
- (4) Maintain temporary or interim parking facilities so that surfacing material cannot be dislodged or carried by other means onto adjoining public or private streets or lanes.
- (5) Screen surface parking, loading, and service areas from adjacent streets and properties using materials that provide a connection between the proposed development and the parking area.
- (6) Design surface parking screening adjacent to hotel or residential uses to be vehicle headlight-proof.
- (7) Design parking structures using architectural features and claddings similar to those of the development to which they are accessory.

## 11.2 Commercial Character Zone Specific Regulations

- (1) Meet parking demand through the use of underground or screened parking. Surface parking is discouraged.
- (2) Parking should not dominate the streetscape or individual sites.

## 11.3 Residential Character Zone Specific Regulations

- (1) Organize residential buildings to minimize impact of servicing functions on streets, accessible open spaces and adjacent properties.
- (2) Design surface parking and loading areas to be overlooked by building fenestration.
- (3) Locate parking within or under a development, or in a rear yard screened from the street.
- (4) Provide parking areas that are accessible only from internal roadways or lanes.

## 11.4 Riverbank Park Character Zone Specific Regulations

- (1) Meet parking demand using underground or screened parking. Surface parking is discouraged.
- (2) Design all parking to be accessible to the public.
- (3) Loading and service areas, other than those prescribed by City bylaws for emergency vehicle access and/or loading are not permitted.

- (4) Temporary loading to buildings will occur from Spadina Avenue at locations designated on the street.
- (5) Exterior on-site waste spaces are not permitted. Subject to City bylaws, all waste must be collected and stored within buildings for pick-up.

## 12.0 Pedestrian Walkways and Hard Surface Amenity Spaces

## 12.1 Intent and Regulations for all Character Zones

- (1) To guide the design of pedestrian walkways and hard surface amenity spaces.
- (2) Design pedestrian walkways to complement the design of the extension of 2<sup>nd</sup> Avenue South and Avenue A South.
- (3) Use weather-resilient materials for all decks, docks, bridges, and walkways that complement the existing paver walkways.
- (4) Design pedestrian walkways to be accessible in all weather conditions.
- (5) Include drainage when building pedestrian walkways.

#### 12.2 Commercial Character Zone Specific Regulations

(1) Refer to section 12.1 for pedestrian walkways and hard surface amenity spaces regulations for the CCZ.

#### 12.3 Residential Character Zone Specific Regulations

(1) Refer to section 12.1 for pedestrian walkways and hard surface amenity spaces regulations for the RCZ.

## 12.4 Riverbank Park Character Zone Specific Regulations

(1) Refer to section 12.1 for pedestrian walkways and hard surface amenity spaces regulations for the RPCZ.

## 13.0 Site and Building Exterior Lighting

## 13.1 Intent and Regulations for all Character Zones

- (1) To guide the design of lighting to prevent light pollution in the riverbank, and to improve site security.
- (2) Avoid light pollution by directing lighting downwards and using full cut off fixtures with horizontally aligned flush mounted (non-protruding) lens.
- (3) Lighting should not compromise the function of adjacent properties.

- (4) Mitigate the impacts of lighting on the riverbank and adjacent ecosystem.
- (5) Use lighting to enhance the safety and security of pedestrians at night.
- (6) Focus lighting on and adjacent to pathways that provide key connections between destinations that people use at night.
- (7) Design site and building lighting to complement the street lighting provided by the City.
- (8) Illuminate landmark buildings where feasible.
- (9) Provide vandal-resistant lighting.

#### 13.2 Commercial Character Zone Specific Regulations

(1) Refer to section 13.1 for site and exterior lighting regulations for the CCZ.

## 13.3 Residential Character Zone Specific Regulations

(1) Refer to section 13.1 for site and exterior lighting regulations for the RCZ.

#### 13.4 Riverbank Park Character Zone Specific Regulations

(1) Refer to section 13.1 for site and exterior lighting regulations for the RPCZ.

## 14.0 Mechanical and Electrical Equipment

#### 14.1 Intent and Regulations for all Character Zones

- (1) Screen mechanical and electrical equipment that is within view on sites and on rooftops. Rooftops will be viewed from above within South Downtown.
- (2) Ensure noise generated by this equipment does not compromise the function of adjacent occupancies.
- (3) Screen mechanical, electrical, and communications equipment from adjacent streets, pathways and from above.

## 14.2 Commercial Character Zone Specific Regulations

(1) Refer to section 14.1 for mechanical and electrical equipment regulations for the CCZ.

## 14.3 Residential Character Zone Specific Regulations

(1) Refer to section 14.1 for mechanical and electrical equipment regulations for the RCZ.

## 14.4 Riverbank Park Character Zone Specific Regulations

 Refer to section 14.1 for mechanical and electrical equipment regulations for the RPCZ.

## 15.0 Landscape

## 15.1 Intent and Regulations for all Character Zones

- (1) To encourage professionally designed, innovative landscape design solutions to link the Downtown with riverbank parks.
- (2) Use design to encourage year-round activity.
- (3) Landscape all open spaces.
- (4) Include landscape designs and planting plans developed by a registered member of the Saskatchewan Association of Landscape Architects with all development submissions.
- (5) Use a variety of landscaping techniques, including soft and hard landscaping to create a unique sensory experience to be enjoyed by a diversity of residents and visitors.
- (6) All trees shall be a minimum 45 millimetres caliper for deciduous trees and 1800 millimetres in height for coniferous trees.
- (7) Plant material, including trees, is to be hardy and durable for the region. Plants should be guaranteed to survive at least two years from the time of planting, and should be replaced if necessary at the developer's cost.
- (8) Design landscaped areas to be self-sustaining in the local climate or provide an adequate irrigation system.

#### 15.2 Commercial Character Zone Specific Regulations

(1) Except for the landscaping requirements for surface parking lots where no grass is permitted, grass may only be used for 25% of the soft landscaping provided on any site.

#### 15.3 Residential Character Zone Specific Regulations

(1) Except for the landscaping requirements for surface parking lots where no grass is permitted, grass may only be used for 50% of the soft landscaping provided on any site.

## 15.4 Riverbank Park Character Zone Specific Regulations

- (1) Landscape open space to complement the landscaping of the riverbank parks.
- (2) Incorporate irrigation systems into landscaped areas.
- (3) Grass may only be used for 50% of soft landscaping provided on any site.

## 16.0 Accessibility

## 16.1 Intent and Regulations for all Character Zones

- (1) To design sites that can be navigated in all seasons, by all people.
- (2) Create an environment that is accessible in all seasons.
- (3) Design sites to be in alignment with the accessibility requirements of the City and the National Building Code.

## 16.2 Commercial Character Zone Specific Regulations

(1) Refer to section 16.1 for accessibility regulations for the CCZ.

## 16.3 Residential Character Zone Specific Regulations

(1) Refer to section 16.1 for accessibility regulations for the RCZ.

#### 16.4 Riverbank Park Character Zone Specific Regulations

(1) Refer to section 16.1 for accessibility regulations for the RPCZ.

#### 17.0 Maps

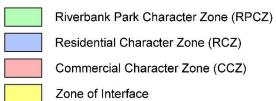
This map is for representation only. Land uses as shown on approved South Downtown Concept Plan



N:\Planning\MAPPING\Wall\_Maps\Zoning\_Map\Zoning Bylaw\DCD1\_South Downtown Concept Plan.dwg

This map is for representation only. Land uses as shown on approved South Downtown Concept Plan





N::Planning:MAPPING:Wall\_Maps\Zoning\_Map\Zoning Bylaw\DCD1\_South Downtown Concept Plan.dwg