Appendix 1



W.W. Ashley Dry Pond

June 20, 2022 Rain Event

Flood Event Information

- 65 mm total rainfall at nearby Aden Bowman rain gauge
- Between a 1-in-5-year and 1-in-25-year event
- Rain started at 12:00 PM
- Rain finished at 5:00 PM
- Peak intensity between 1:00 to 2:00 PM
- Pond was fully drained at 8:00 PM



WW Ashley Dry Pond



A. A. 18.1

June 20 – 12:30 PM





A. 16 M. C.

June 20 – 1:30 PM






A. 16.18.1

June 20 – 1:45 PM






June 20 – 2:00 PM





AANDAN

June 20 – 2:00 PM





Acres

June 20 – 2:00 PM



City of Saskatoon

A. 16 (18.16)

June 20 – 5:00 PM



City of Saskatoon

A. 6. 18 A.

June 20 – 5:00 PM



City of Saskatoon

. A. A. MARCH

June 20 – 6:00 PM



City of Saskatoon

A. 16 MA.

June 20 – 8:00 PM



City of Saskatoon

A. H. W. Cal





City of Saskatoon

A. 10 10 10

June 21 – 9:30 AM





A. H. MARIN

June 21 – 9:30 AM



City of Saskatoon

A. 16 M. C.

June 21 – 9:30 AM



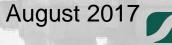


Historical high-risk flooding areas at nearby intersections



Lansdowne Ave - 1st St E



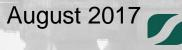




Lansdowne Ave - 1st St E









Dufferin Ave - 1st St E






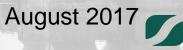


Dufferin Ave - 1st St E









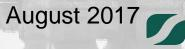


Broadway Ave - Taylor St











Broadway Ave - Taylor St



