## **Civic Conservatory Renewal – Conceptual Programming Options (Expansion)**

### **Proposed Space Programming Summary**

The following space programming floor areas are consistent in both of the proposed conceptual programming options:

### **Existing Conservatory:**

•	Gathering Area	100 m <sup>2</sup> (1,076 ft <sup>2</sup> )
•	Seasonal Plantings	90 m <sup>2</sup> (968 ft <sup>2</sup> )

### New Spaces:

•	Washrooms Operations Area Circulation (including new corridor)	51 m <sup>2</sup> (549 ft <sup>2</sup> ) 80 m <sup>2</sup> (861 ft <sup>2</sup> ) 240m <sup>2</sup> (2,583 ft <sup>2</sup> ) <b>1,143 m<sup>2</sup> (12,303 ft<sup>2</sup>)</b>
•	Gathering Area Mechanical Room	112 m <sup>2</sup> (1,205 ft <sup>2</sup> ) 115 m <sup>2</sup> (1,238 ft <sup>2</sup> )
•	Arid Biome Tropical Biome	125 m² (1,345 ft²) 420 m² (4,520 ft²)
	Anial Diamas	105 2 (1 015 #2)

Drawings and photographs supplied by aodbt Architecture and Interior Design and DIALOG Architecture.

### 'Modular' Conceptual Option

### **Programming Goals:**

- 1. A gradient of programming for multiple experiences;
- 2. Safe crossing of Spadina Avenue;
- 3. The idea of the 'non-space' the existing Conservatory building without plants;
- 4. Pedestrian accessibility in and out of the building; and
- 5. Historical connections Memorial Garden enclosure.

Programming goals determined through the first stakeholder engagement workshop in Sept. 2018.

### 'Modular' Option Site Plan:





**MODULAR OPTION - !** 




## Section:




# Perspective Drawing:




# Massing Model Views:




MODULAR Aerial view - East (River) side



MODULAR Front Elevation view looking southeast (from Spadina Ave.)



MODULAR South Elevation view looking northeast (from Spadina Ave.)



Modular building site placement options – view looking northeast from Spadina Ave.

### 'Expand' Conceptual Option

### **Programming Goals:**

- 1. Family and community usage;
- 2. Embrace the space as a multi-cultural gathering location;
- 3. Explore ways of representation of a diverse community;
- 4. Conservatory as a 'connection hub'; and
- 5. Provide for indoor and outdoor horticultural education.

Programming goals determined through the first stakeholder engagement workshop in Sept. 2018.

### 'Expand' Option Site Plan:





**EXPAND OPTION** 


### Section:




# Perspective Drawing:




# Massing Model Views:




EXPAND Aerial View - East (River) side



EXPAND South Elevation view looking northeast (from Spadina Ave.)




EXPAND East (River) Elevation view looking northwest




**EXPAND** Front / West Elevation view looking south (from Spadina Ave.)


# Options Comparison:








EXPAND




MODULAR



EXPAND







EXPAND