

CITY OF SASKATOON

DATA DRIVEN INSIGHTS





WCCD

WORLD COUNCIL
ON CITY DATA



**DATA FOR
CANADIAN
CITIES**

ABOUT THE WORLD COUNCIL ON CITY DATA

www.dataforcities.org

The World Council on City Data (WCCD) was founded in 2014 and exists to help communities of all sizes - in Canada and across the globe - to embrace standardized, independently verified, and globally comparable city data to become more sustainable, resilient, prosperous inclusive and smart. Since its founding, the WCCD has been working with 100 cities worldwide and has helped these cities to adopt ISO 37120, the first international standard for city data. The WCCD and ISO 37120 are a truly "Made in Canada" initiative – with their ultimate creation primarily spearheaded by Canadian urban thinkers and city leaders. The standard includes 104 indicators across 19 themes and standardizes a set of city services and quality of life. ISO 37120 provides cities with quantitative, globally comparable and independently verified local-level data enabling any city, of any size, to measure and compare its social, economic, and environmental progress internally year over year, and also in relation to other peer cities locally and globally. The WCCD is now also operationalizing two new standards: ISO 37122 Indicators for Smart Cities and ISO 37123 Indicators for Resilient Cities across its rapidly growing network. The WCCD has led the development of this "ISO 37120 Series" of three global standards to support cities in Canada and globally in building a global framework for city data that allows cities to drive measurable progress for sustainable, resilient and smart futures.

ISO 37120



WORLD COUNCIL
ON CITY DATA

The City of Saskatoon

achieved WCCD ISO 37120 Platinum Certification in 2019 – supported by the Government of Canada – having reported over 90 standardised city-level indicators, across nineteen themes.



ABOUT THE DATA FOR CANADIAN CITIES PROJECT

Equipping city leaders across Canada with high-calibre, comparable, and independently verified municipal data, the Data for Canadian Cities Project is a transformative, three-year, Canada-wide project that is currently underway in fifteen data-driven municipalities across the country. Supported by the Federal Ministry of Infrastructure and Communities, the Project provides city leaders with the kind of data they need to make important decisions, but also strengthens internal benchmarking, while enabling robust, apples-to-apples comparisons with thirty cities across Canada, and one hundred cities worldwide. From strengthening sustainability planning to driving economic development to achieving climate-change objectives, and informing critical investment decisions, the Data for Canadian Cities Project offers municipal decision-makers across the country the essential data that they need to create smarter, more sustainable, resilient, prosperous and inclusive communities.

THE DATA FOR CANADIAN CITIES PROJECT – PARTICIPATING MUNICIPALITIES

Fifteen new Canadian municipalities participating in the Data for Canadian Cities Project join established WCCD member cities to create a cohort of thirty WCCD-certified Canadian cities. Graphs in this document showcase cities in this cohort as well as appropriate global peers. Peer cities are selected on the basis of various criteria, including for example population size, density, economic profile, demographic makeup and location.



SASKATOON

PLANNING FOR GROWTH AND QUALITY OF LIFE



SASKATOON: PLANNING FOR GROWTH AND QUALITY OF LIFE

A TRAJECTORY OF SUSTAINABLE GROWTH



WCCD

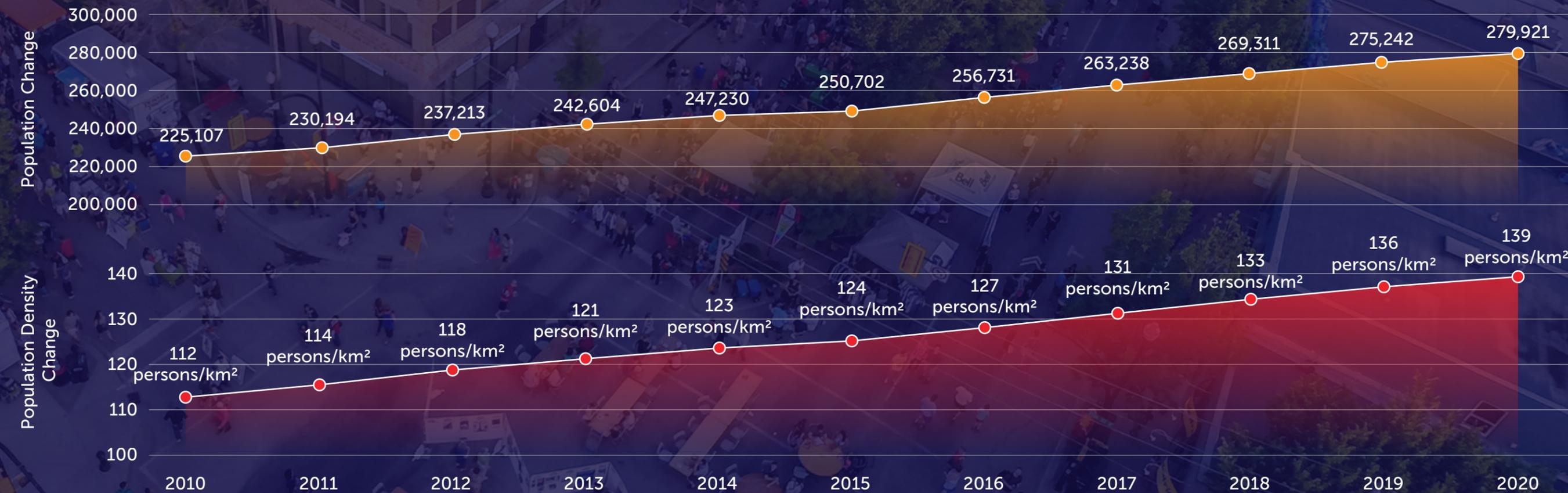
WORLD COUNCIL
ON CITY DATA



DATA FOR
CANADIAN
CITIES

Population and Population Density

ISO 37120



SASKATOON: PLANNING FOR GROWTH AND QUALITY OF LIFE

EASE OF ACCESS TO WORK



WCCD

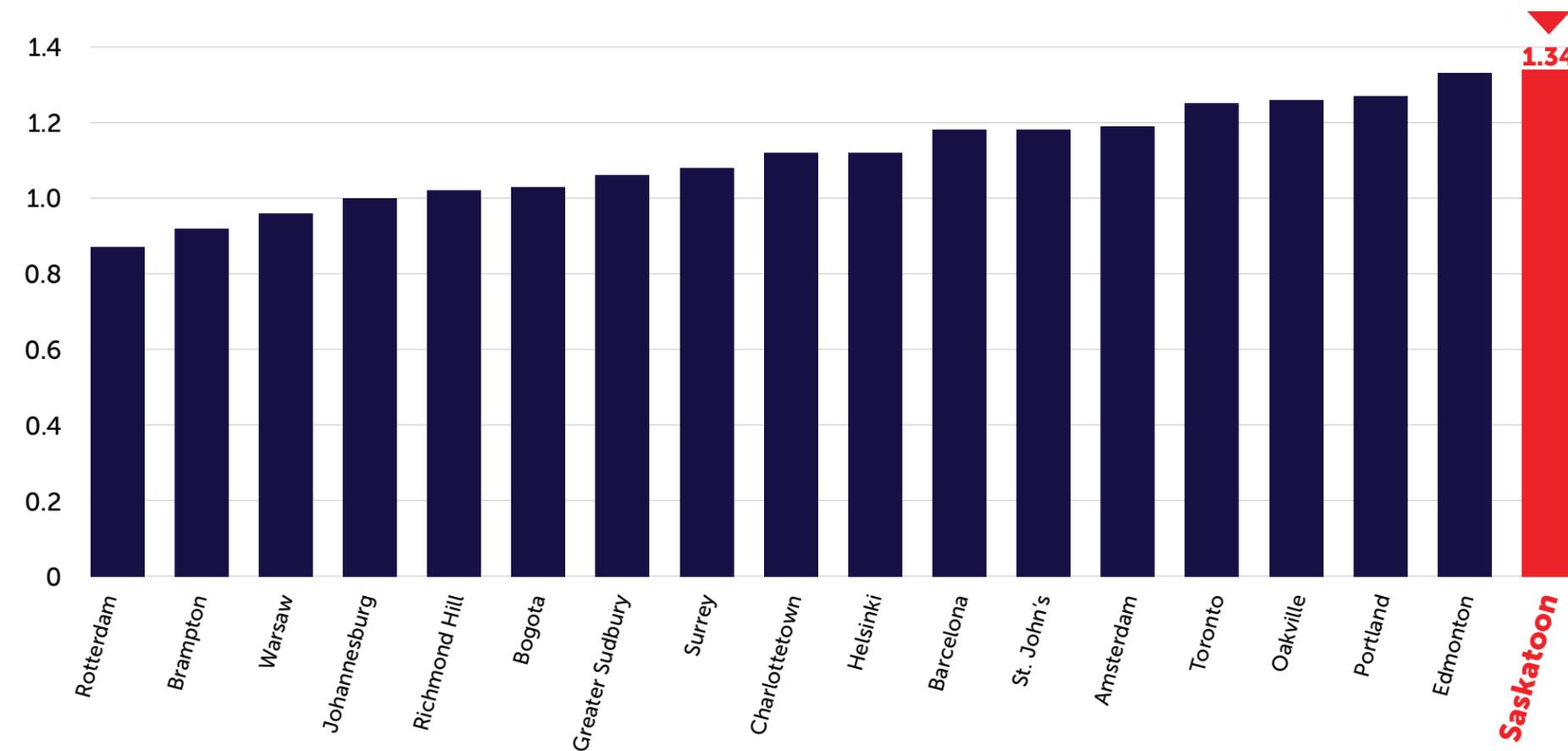
WORLD COUNCIL ON CITY DATA



DATA FOR CANADIAN CITIES

Jobs/Housing Ratio

ISO 37120 Indicator 21.3





SASKATOON: PLANNING FOR GROWTH AND QUALITY OF LIFE

PROMOTING AFFORDABILITY AND PROSPERITY



WCCD

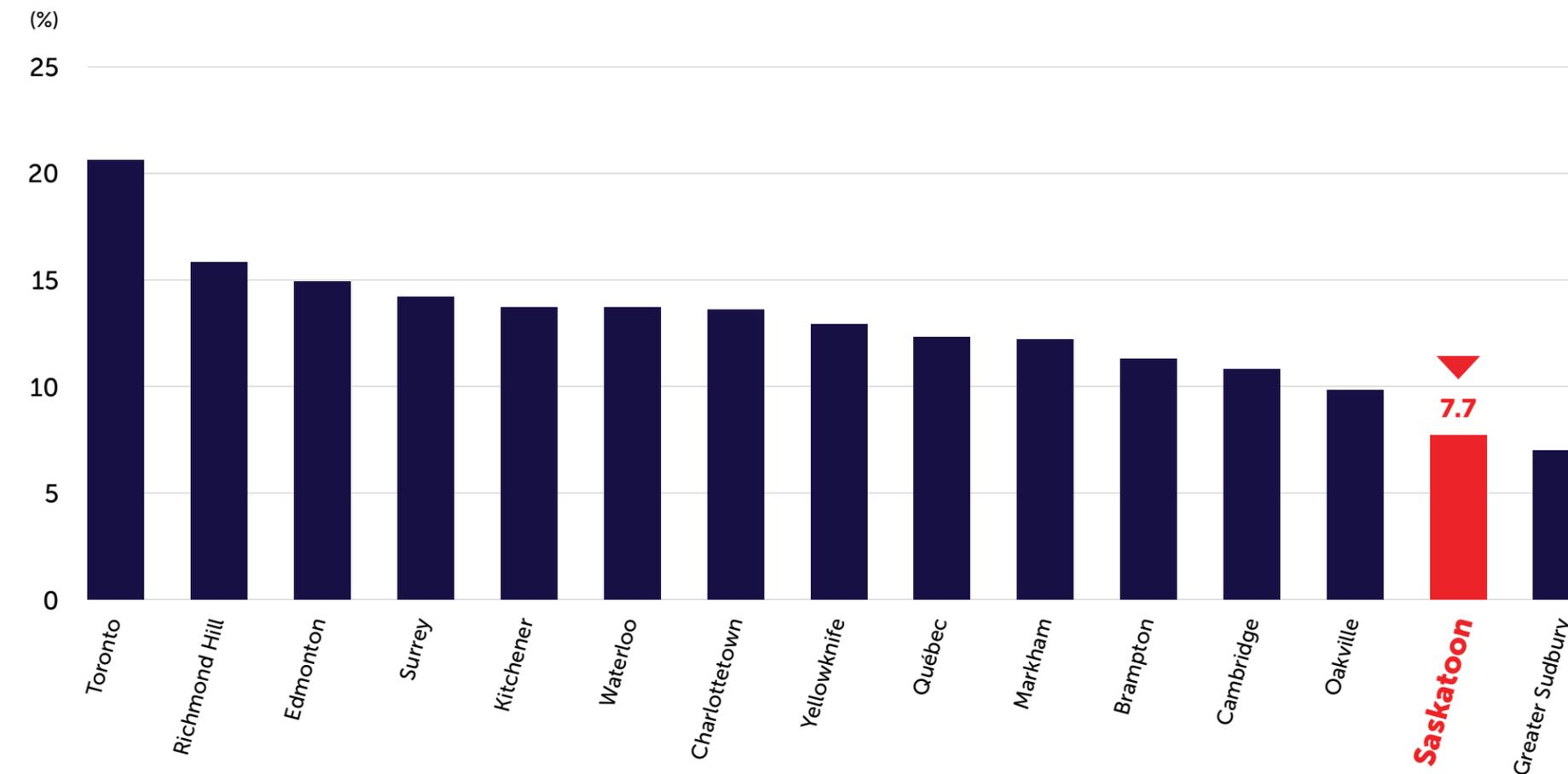
WORLD COUNCIL
ON CITY DATA



DATA FOR
CANADIAN
CITIES

Percentage of City Population Living Below the National Poverty Line

ISO 37120 Indicator 13.2





WCCD

WORLD COUNCIL
ON CITY DATA



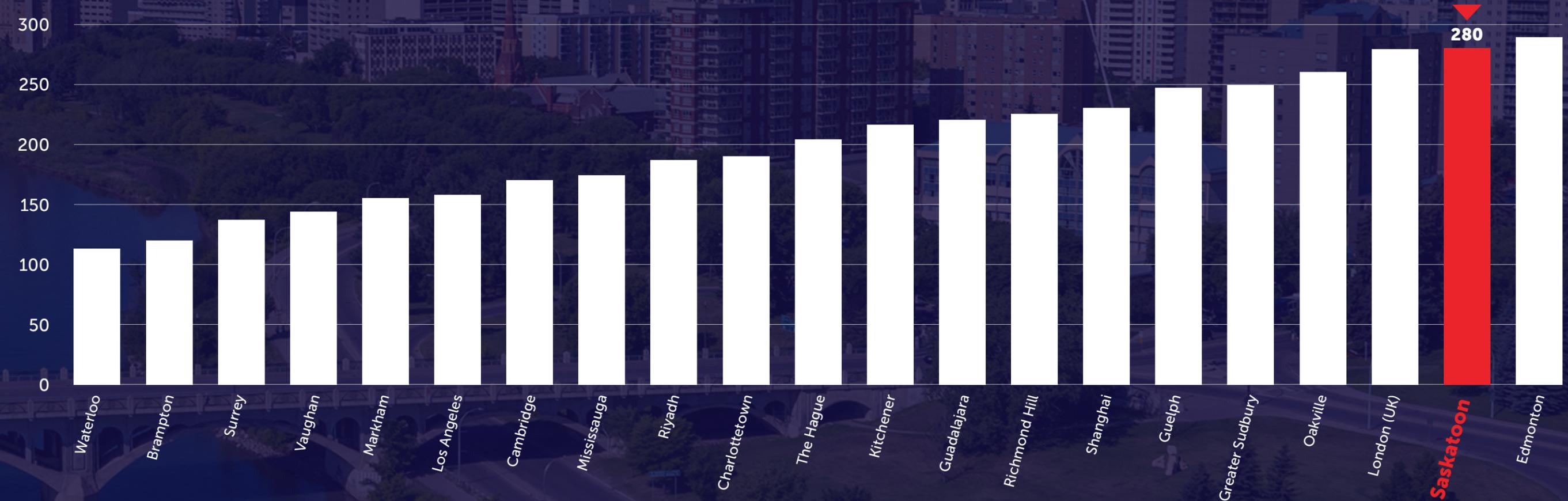
DATA FOR
CANADIAN
CITIES

SASKATOON: PLANNING FOR GROWTH AND QUALITY OF LIFE

SUPPORTING HEALTHY CITIZENS

Number of Physicians per 100 000 Population

ISO 37120 Indicator 11.3



SASKATOON

NURTURING
ECONOMIC
DIVERSITY AND
PROSPERITY



WCCD

WORLD COUNCIL
ON CITY DATA



DATA FOR
CANADIAN
CITIES

WCCD

SASKATOON: NURTURING
ECONOMIC DIVERSITY AND
PROSPERITY

SUPPORTING
A VARIED
ECONOMIC
LANDSCAPE



WCCD

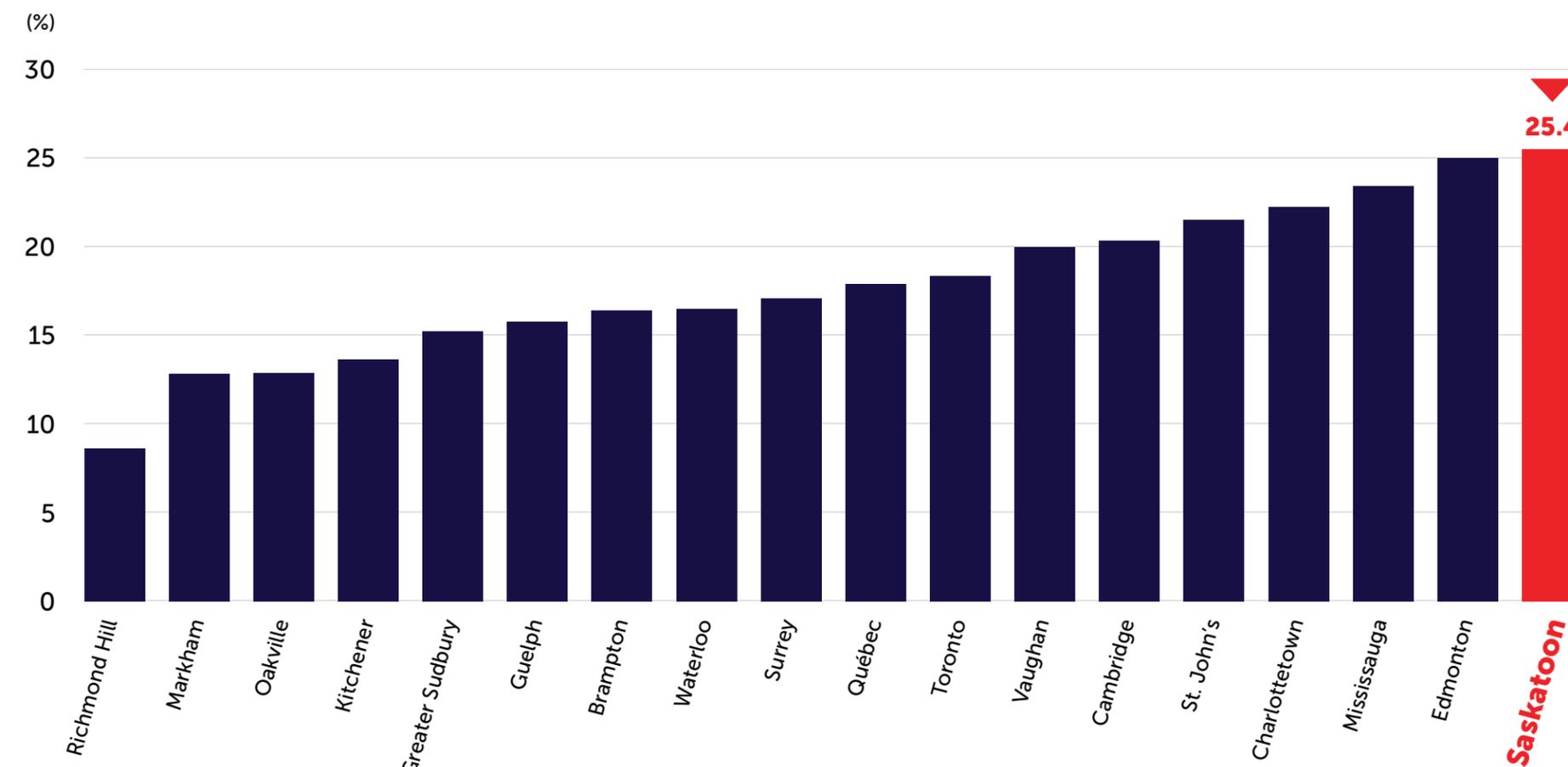
WORLD COUNCIL
ON CITY DATA



DATA FOR
CANADIAN
CITIES

Assessed Value of Commercial and Industrial Properties as a Percentage of Total Assessed Value of All Properties

ISO 37120 Indicator 5.2



**SASKATOON: NURTURING
ECONOMIC DIVERSITY AND
PROSPERITY**

**ENCOURAGING
ENTREPRENEURSHIP**

**Number of Businesses per 100 000
Population**

ISO 37120 Indicator 5.5



**NUMBER OF BUSINESSES IN
SASKATOON**

4,432

per 100 000 population

SASKATOON: NURTURING
ECONOMIC DIVERSITY AND
PROSPERITY

ENCOURAGING
ENTREPRENEURSHIP



WCCD

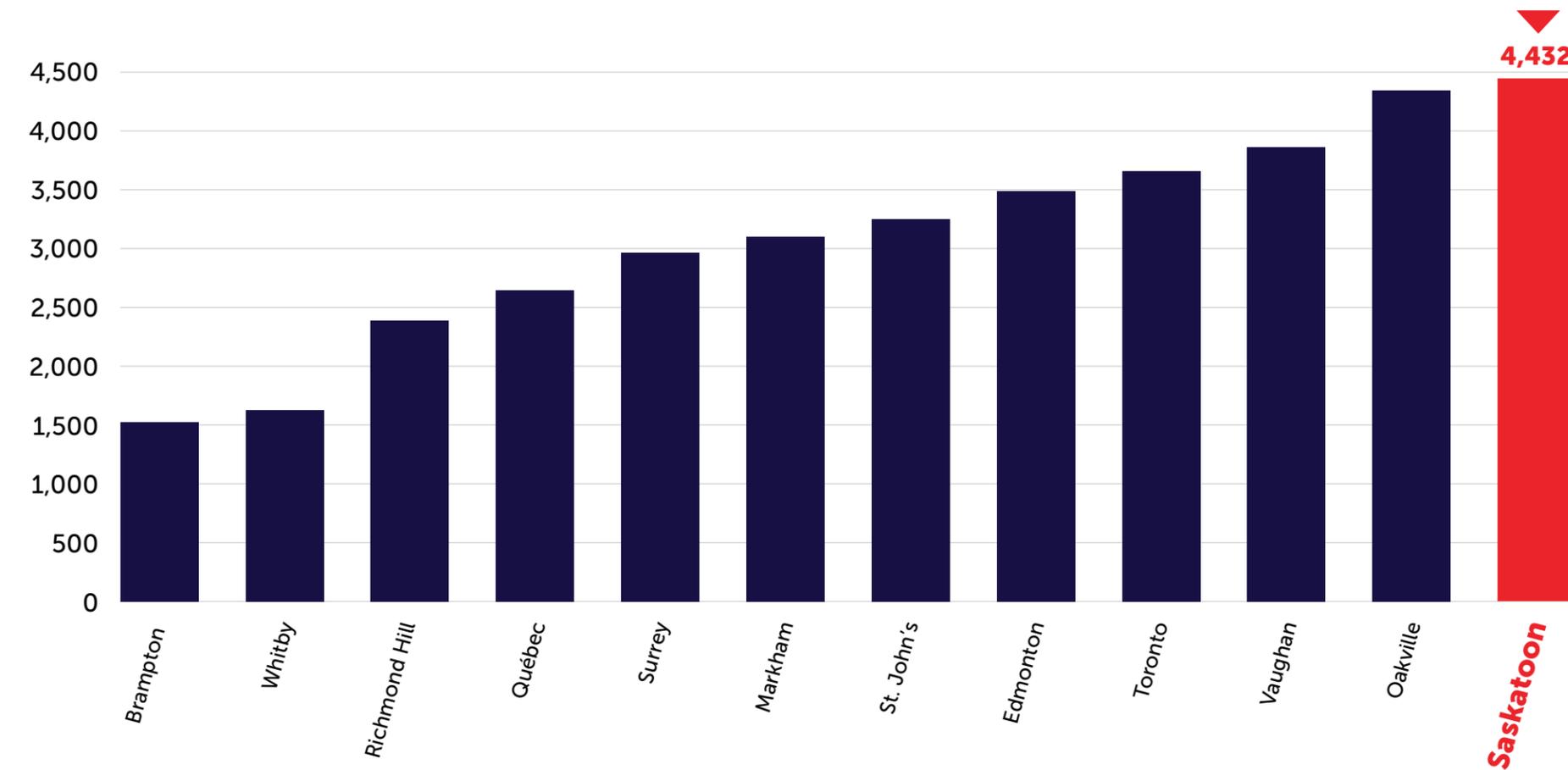
WORLD COUNCIL
ON CITY DATA



DATA FOR
CANADIAN
CITIES

Number of Businesses per 100 000 Population

ISO 37120 Indicator 5.5



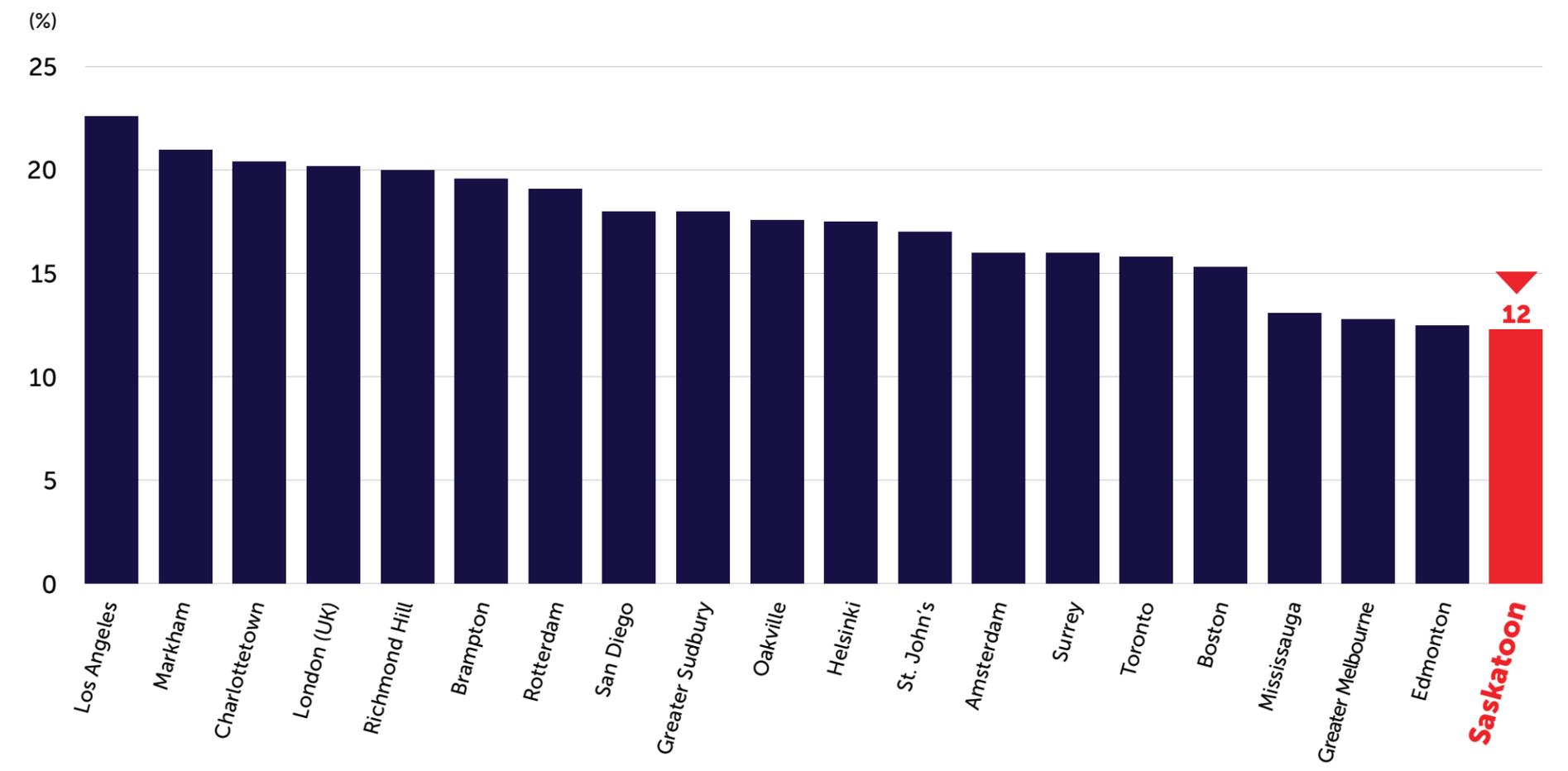


**SASKATOON: NURTURING
ECONOMIC DIVERSITY AND
PROSPERITY**

**FOSTERING
LIFELONG
OPPORTUNITY**

Youth Unemployment Rate

ISO 37120 Indicator 5.4



SASKATOON: NURTURING ECONOMIC DIVERSITY AND PROSPERITY

A HIGHLY QUALIFIED WORKFORCE FOR A SUSTAINABLE FUTURE



WCCD

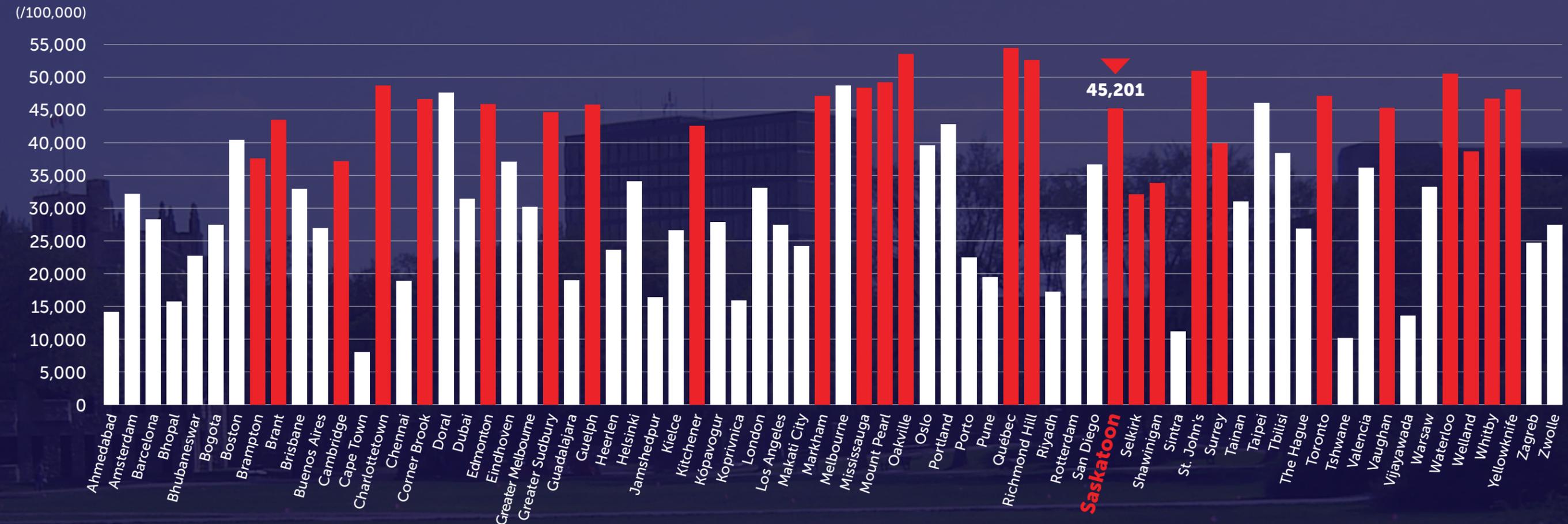
WORLD COUNCIL ON CITY DATA



DATA FOR CANADIAN CITIES
WCCD

Number of Higher Education Degrees per 100 000 Population

ISO 37120 Indicator 6.6



PHOTOS REQUIRING ATTRIBUTION

Derek Blackadder, 2009, IMG_9417, <https://www.flickr.com/photos/dblackadder/3562993080/>. <https://creativecommons.org/licenses/by-sa/2.0/>.

Tourism Saskatoon, 2018, Broadway Neighbourhood, https://assets.simpleviewinc.com/simpleview/image/upload/c_limit,h_1200,q_75,w_1200/v1/clients/saskatoon/Neighbourhoods_Broadway_1__501970f7-efba-4ac6-bfd7-c6878d669326.jpg.

Saskatoon Housing Initiatives, Houses1, https://images.squarespace-cdn.com/content/v1/58dd630f3a0411286bd918ad/1496355552808-G6G6AXRXYWDYGW1VHNY/ke17ZwdGBToddI8pDm48kGyLn1IbHrDwQHZv8IXEjMQUqsxRUqqbr1mOJYKfIPR7LoDQ9mXPOjoJoqy81S2I8N_N4V1vUb5AoIIIbLZhVYxCRW4BPu10St3TBAUQYVKcnTKOje1zNkf9Y14YnMUBJbNT2MMtUrtLwSnDAXaDD9C5-tlOkDo8_QaVc9h4mdfp/houses1.jpg.

SriMesh 2007, The Bowl as viewed from the College Building U of S Saskatoon Saskatchewan Canada, <https://en.wikipedia.org/wiki/File:TheBowl-UofS.jpg>. <http://creativecommons.org/licenses/by-sa/3.0/>.



WCCD

WORLD COUNCIL
ON CITY DATA



WCCD

**DATA FOR
CANADIAN
CITIES**



City of
Saskatoon